# Space Weather and Potential Impact on Earth's Climate and Seismic activities

Kongpop U-yen December 19, 2010

#### **Notes**

- This is a personal research and is NOT associated with any organization.
- This research focuses on the overview of the solar system and the connection between Earth, Sun and everything else surrounding the solar system.
- All material presented are freely available in the public domain.

#### Overview

- Introduction
  - Solar system and its dynamics
  - Milky way
  - Universe
- Climate change in the solar system
  - At the edge of the solar system
  - Inside the solar system
  - Impact on Earth's Climate and Seismic activities
- Connection between natural disasters on Earth and space weather
- Galactic superwave theory



Type: SBbc (barred spiral galaxy)

Number of stars: 100-400 billion stars

Mass:  $5.8 \times 10^{11} \, \text{M}\odot$ 

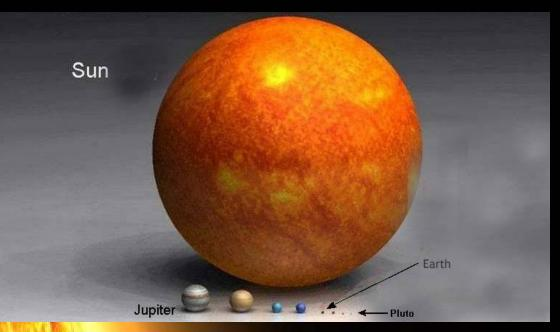
Diameter: 100,000 light years



- Solar system
- Milky way galaxy
- Universe

Source: Wikipedia

# Solar System




- Consists of eight major planets
- The sun contains
   ~99.86% of the total
   mass in the solar
   system

Herefighet istit her ister light spirit spirit herefisher istituteliste istitutelistis istitutel

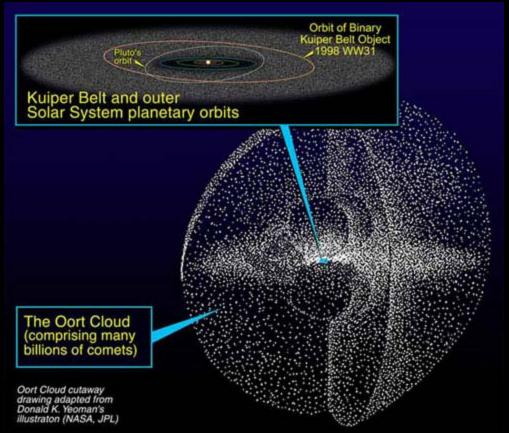
## Solar System: Comets & Asteroids

<u>Asteroids</u> are mostly small Solar System bodies composed mainly of <u>refractory</u> rocky and metallic <u>minerals</u>.

The main asteroid belt occupies the orbit between Mars and Jupiter, between 2.3 and 3.3 AU from the Sun. It is thought to be remnants from the Solar System's formation that failed to coalesce because of the gravitational interference of Jupiter.

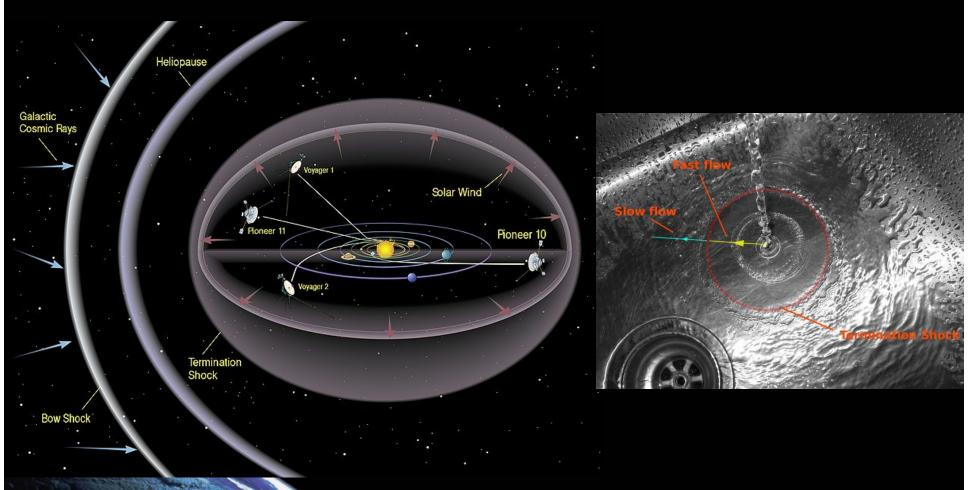


The Kuiper belt, the region's first formation, is a great ring of debris similar to the asteroid belt, but composed mainly of ice.

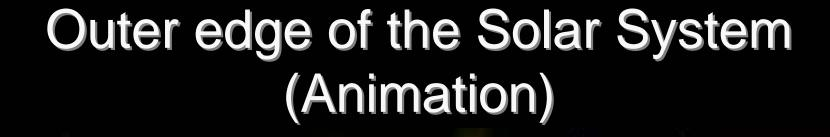


Oort cloud is a spherical cloud of up to a trillion icy objects that is believed to be the source for all long-period comets and to surround the Solar System at roughly 50,000 AU (around 1 <u>light-year</u> (LY)), and possibly to as far as 100,000 AU (1.87 LY).

# Outer edge of the Solar System

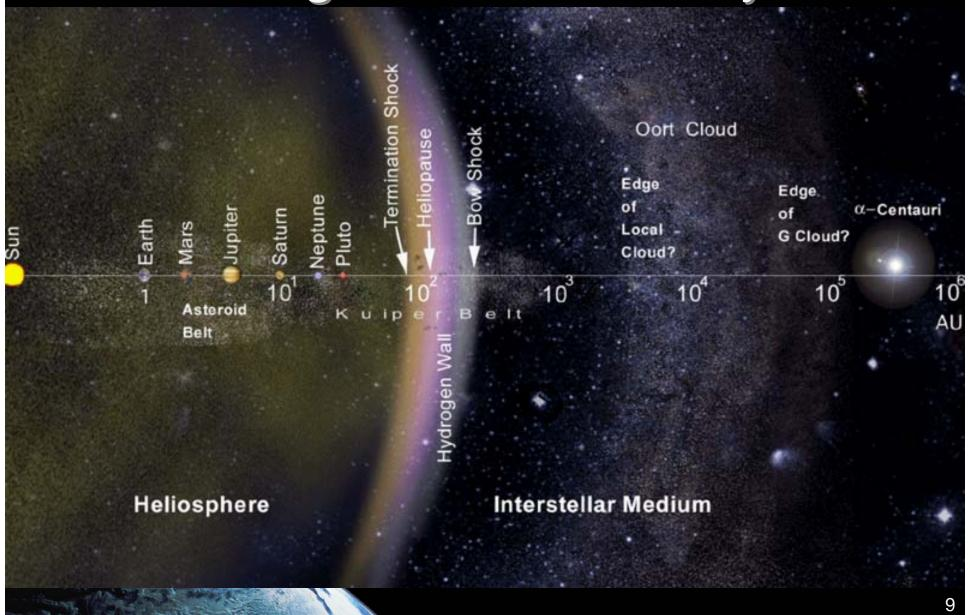


The **heliosphere** is a bubble in <u>space</u> "blown" into the <u>interstellar medium</u> (the hydrogen and helium gas that permeates the <u>galaxy</u>) by the <u>solar wind</u>.






# Outer edge of the Solar System




# Solar System View From the Outside





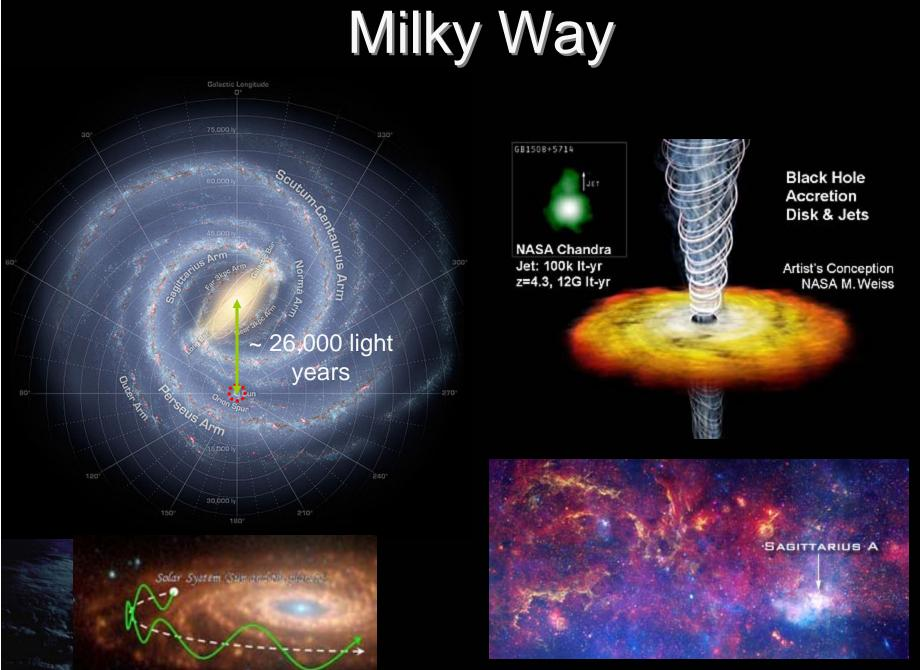
# Solar System in Milky Way Galaxy



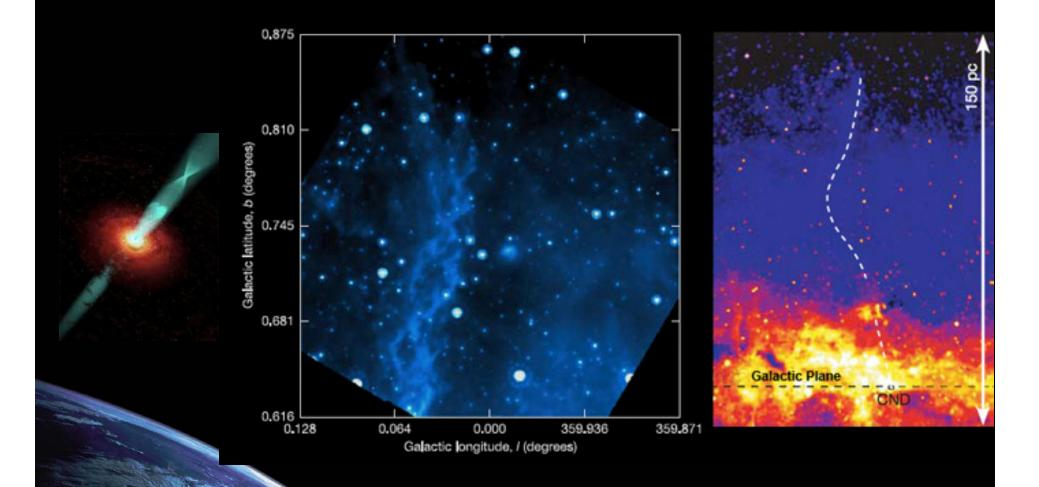
Traveling at the speed of about 155 miles (250 kilometers) per second, the Sun completes one revolution around the galactic center in about 220 million years.

12





#### Jet Stream at the Center of the Milky Way




The Double Helix Nebula: a magnetic torsional wave propagating out of the Galactic centre, by Mark Morris, Keven Uchida, and Fuan Do

#### Core of Galaxy NGC 4261


#### Hubble Space Telescope

Wide Field / Planetary Camera

Ground-Based Optical/Radio Image




HST Image of a Gas and Dust Disk



380 Arc Seconds 88,000 LIGHT-YEARS

1.7 Arc Seconds 400 LIGHT-YEARS

# Milky Way Black Hole



# Milky Way Simulation (By Ants)







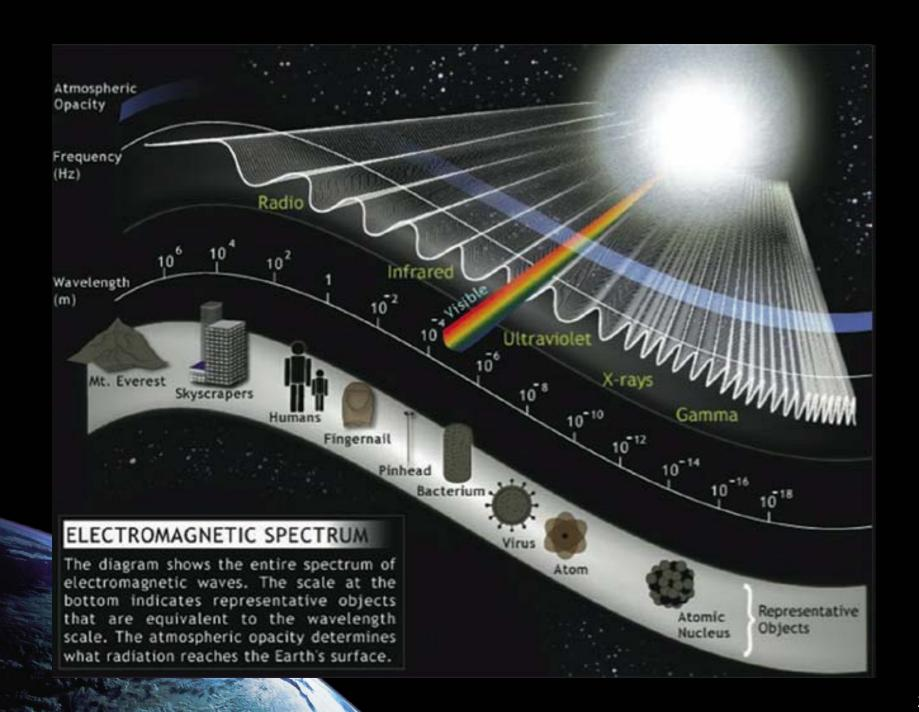




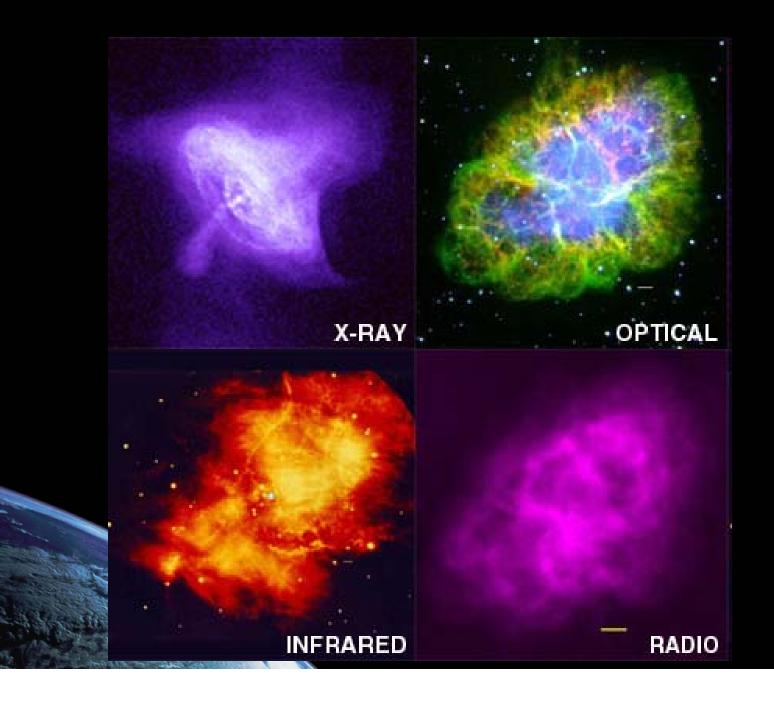


the formation of an unusual preplanetary nebula in one of the most perfect geometrical spirals ever seen.

# **Exploration of the Universe**

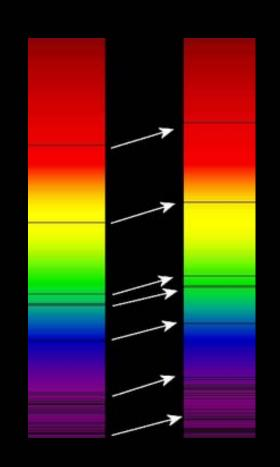


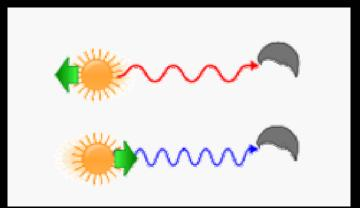
#### Nebula at four different frequency spectrums



### Redshift

In physics and astronomy, redshift occurs when electromagnetic radiation—usually visible light—emitted or reflected by an object is shifted towards the (less energetic) red end of the electromagnetic spectrum due to the Doppler effect or other gravitationally-induced effects. More generally, redshift is defined as an increase in the wavelength of electromagnetic radiation received by a detector compared with the wavelength emitted by the source. This increase in wavelength corresponds to a drop in the frequency of the electromagnetic radiation. Conversely, a decrease in wavelength is called blue shift.

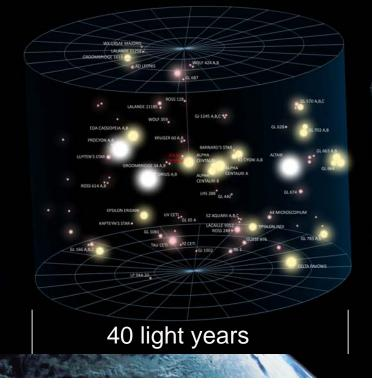


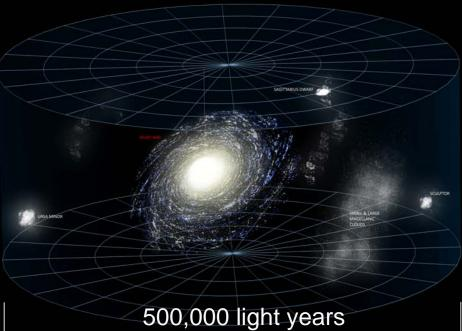


# Milky Way Visible spectrum of Milky way

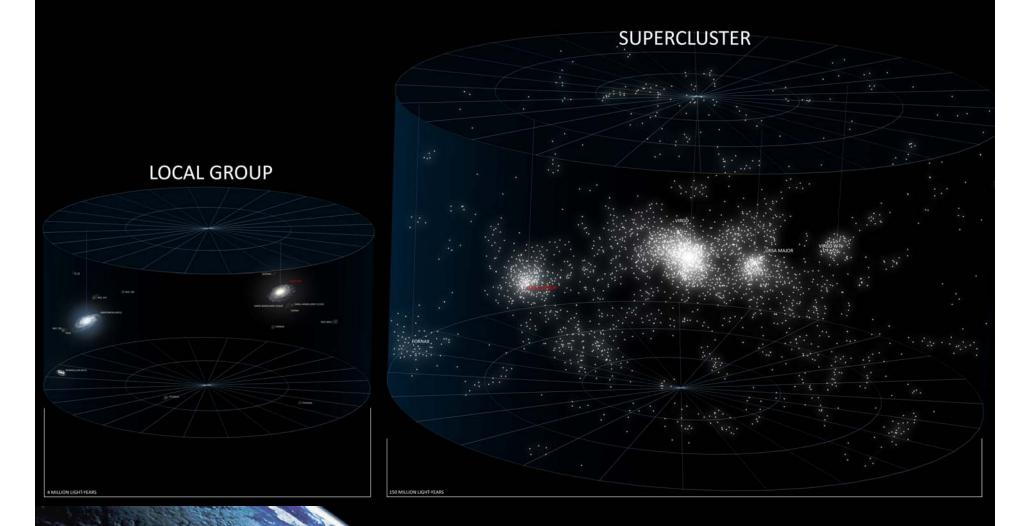
#### **SUN'S NEIGHBORHOOD**

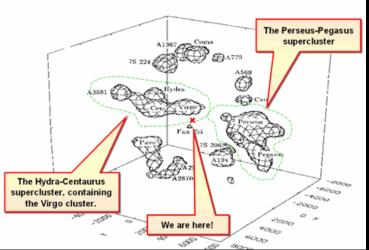
#### GALACTIC REALM



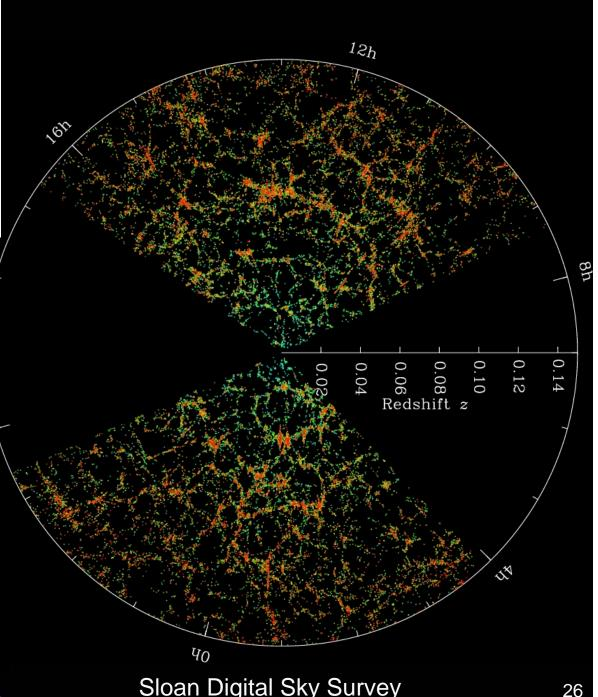


## Zoom out even more



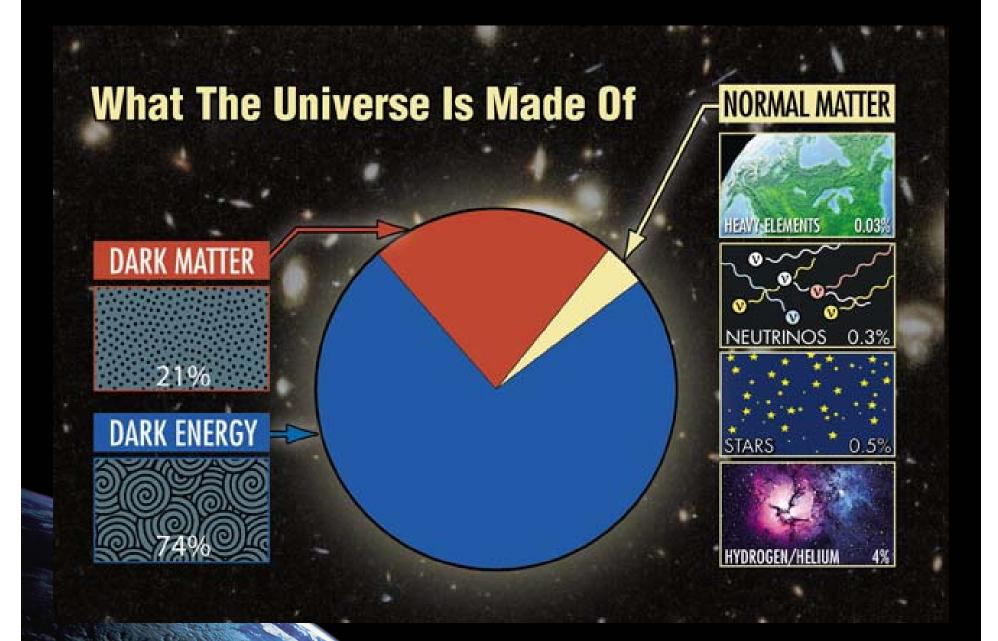


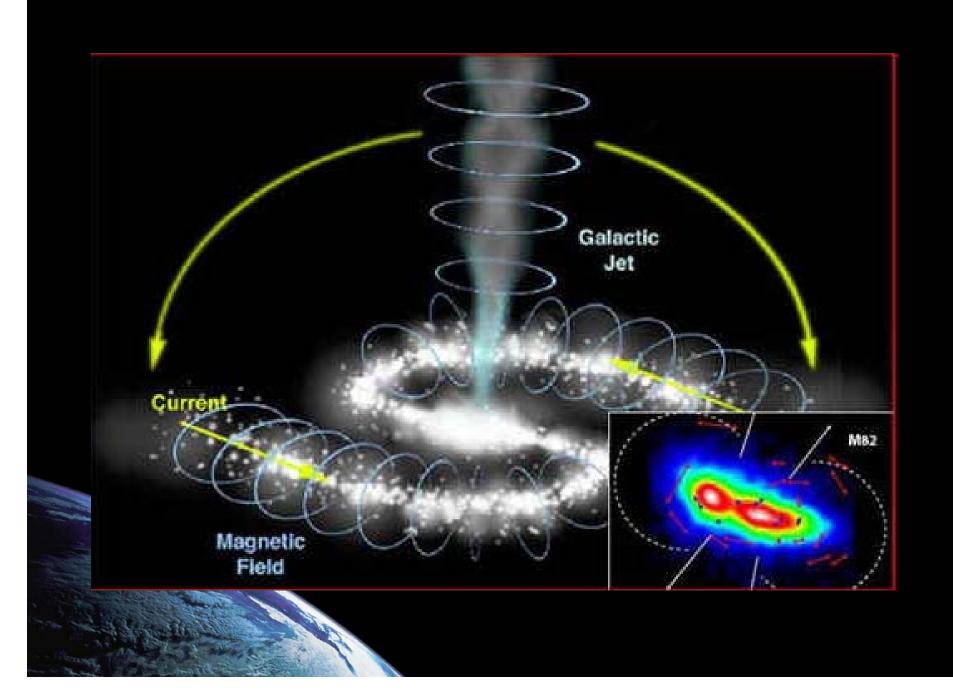
Large scale structure in the northern equatorial slice of the SDSS main galaxy redshift sample. The slice is 2.5 degrees thick, and galaxies are color-coded by luminosity.



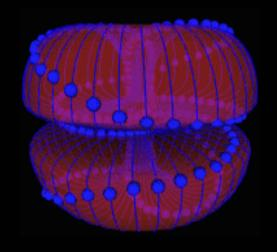
ualization of Visible Un

Sloan Digital Sky Survey





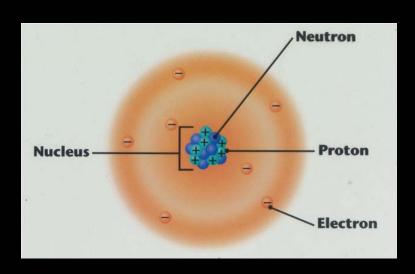
#### Schwarzschild Proton



The nucleari of the atom is a black hole proton attached together by gravitational force — orbiting each other at the speed of light.

Schwarzschild Proton describes the nuclei of an atom as a mini black hole, where protons are attracted to each other by gravitation rather than some mysterious undefined "strong force." This radical new view of the quantum world produces a unification of the forces and appropriately predicts measured values for the nucleon of atoms.

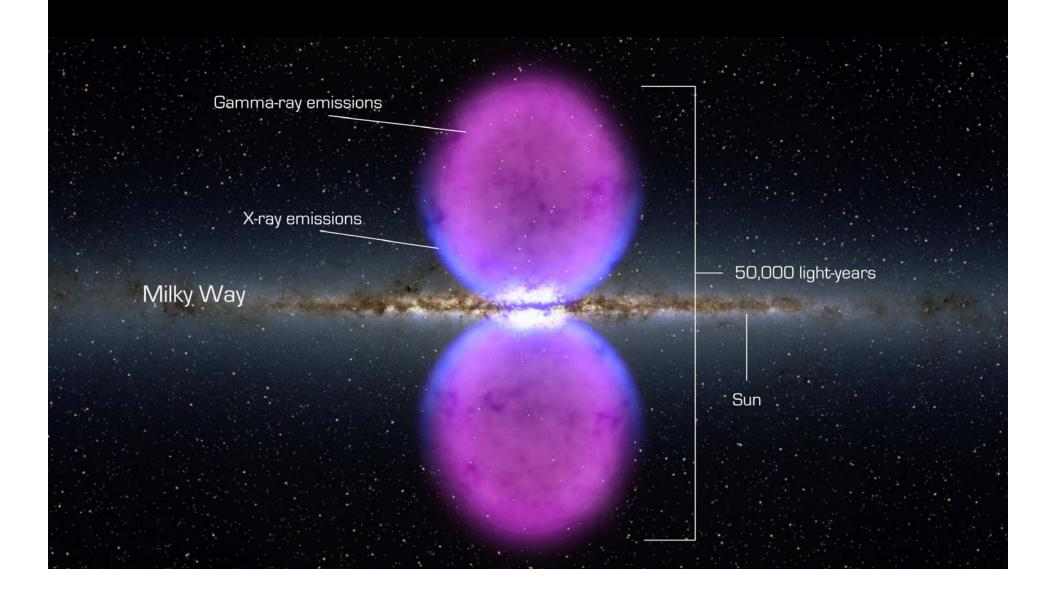
#### **Atom**




- Solar System Model-Ernest Rutherford discovered that the atom is mostly empty space with a dense positively charged nucleus surrounded by negative electrons.
- Neutron: a subatomic particle with no net electric charge and a mass slightly larger than that of a proton.

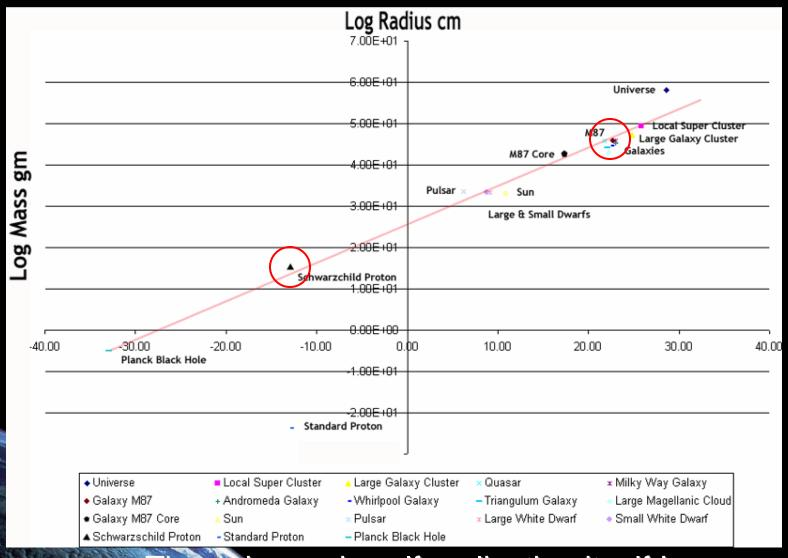
the regions or clouds in which electrons would most likely be found.

# Our Milky Way





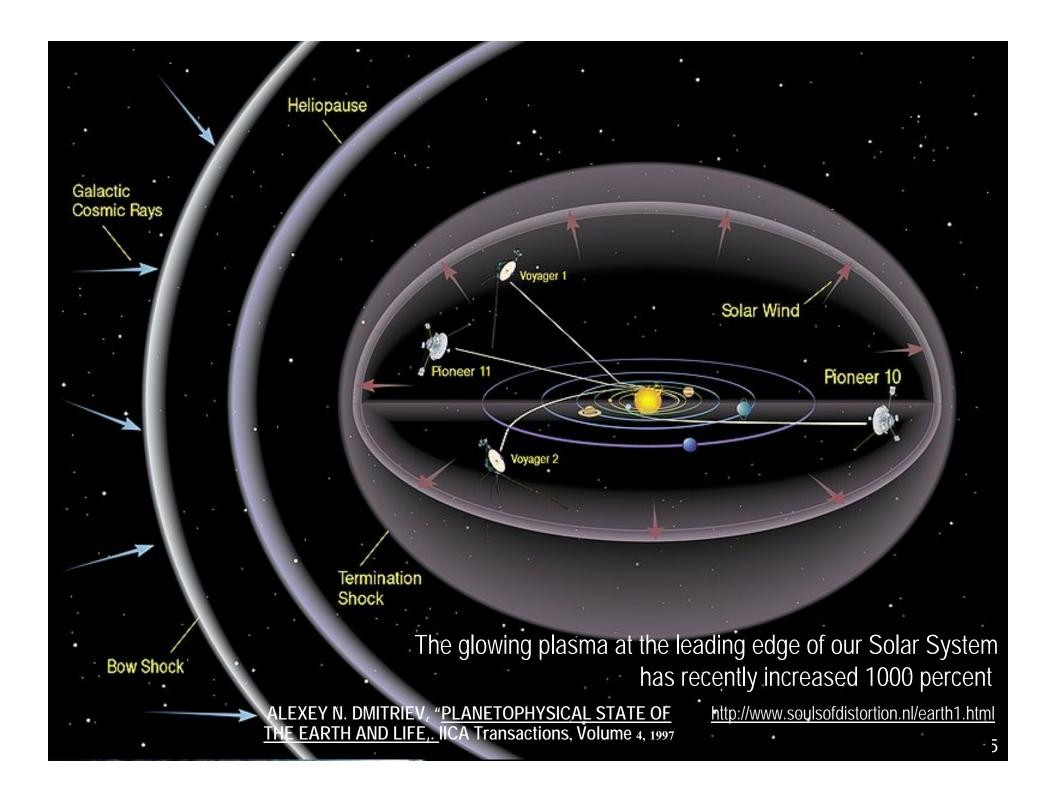
#### A scaling law for Organized Matter of Mass VS Radius



The universe is self replicating itself!

# Climate Change in Our Solar System

- At the edge of the solar system
- Changes at the Sun
- Changes inside the solar system

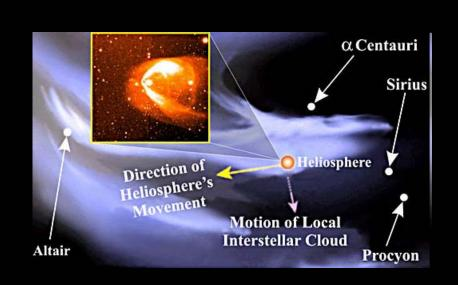


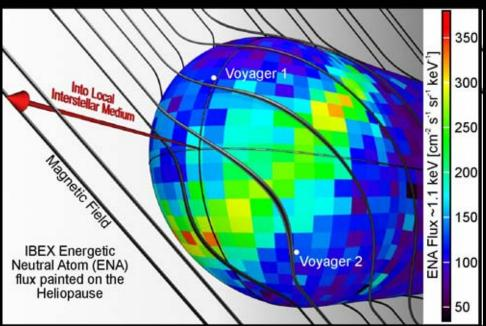
# ALEXEY N. DMITRIEV Paper Summary

- Current Planet-to-Physical alterations of the Earth are becoming irreversible. Strong evidence exists that these transformations are being caused by highly charged material and energetic non-uniformity's in anisotropic interstellar space which have broken into the interplanetary area of our Solar System.
- This "donation" of energy is producing hybrid processes and excited energy states in all planets, as well as the Sun.

## Giant Ribbon Discovered at the Edge of the Solar System

At the boundary of our Solar System, the interactions between solar wind particles and interstellar medium particles create Energetic Neutral Atoms (ENAs), particles with no charge that move very fast.

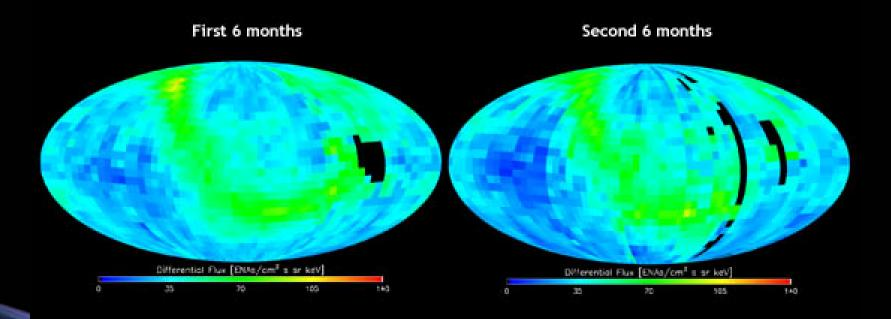




Although scientists knew that their models would be tested by the IBEX measurements, the existence of the ribbon is "remarkable" says Geoffrey Crew, a Research Scientist at MIT and the Software Design Lead for IBEX. "It suggests that the galactic magnetic fields are much stronger and exert far greater stresses on the heliosphere than we previously believed." - Sciencedaily.com

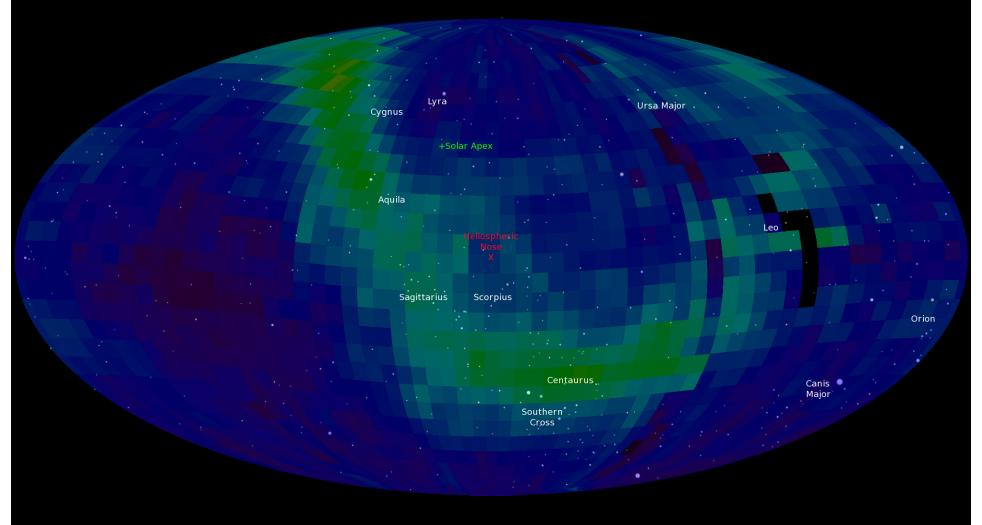
#### **IBEX Measurement**

#### ~1.74 keV

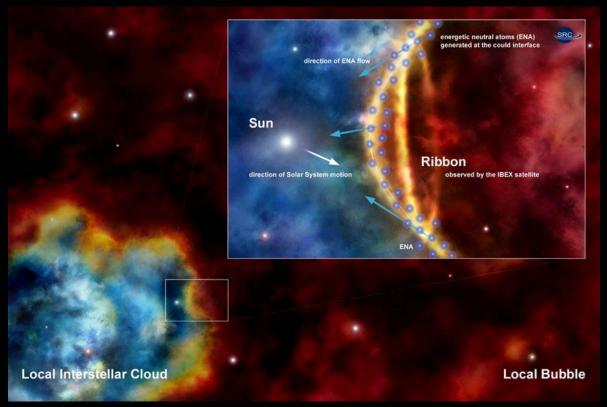


Overall, the intensity of ENAs has dropped 10% to 15%, and the hotspot has diminished and spread out along the ribbon.

## The Ribbon observed by the Interstellar Boundary Explorer (IBEX) Mission



## The IBEX Ribbon: Are we in for a new era in the Sun's voyage through the Galaxy?



Scientists suggest that the Ribbon of enhanced emissions of Energetic Neutral Atoms, discovered last year by a NASA Small Explorer satellite IBEX, could be explained by a geometric effect coming up because of approach of the Sun to the boundary between the Local Cloud of interstellar gas and another cloud of a very hot gas called the Local Bubble. If this hypothesis is correct, IBEX is catching matter from a hot neighboring interstellar cloud, which the Sun might enter in a hundred years.

### NASA Confirms Solar System is <u>unexpectedly</u> passing through Galactic Clouds

#### Voyager Makes an Interstellar Discovery

+ Play Audio | + Download Audio | + Join mailing list

**December 23, 2009:** The solar system is passing through an interstellar cloud that physics says should not exist. In the Dec. 24th issue of *Nature*, a team of scientists reveal how NASA's Voyager spacecraft have solved the mystery.

"Using data from Voyager, we have discovered a strong magnetic field just outside the solar system," explains lead author Merav Opher, a NASA Heliophysics Guest Investigator from George Mason University. "This magnetic field holds the interstellar cloud together and solves the long-standing puzzle of how it can exist at all."

Right: Voyager flies through the outer bounds of the heliosphere en route to interstellar space. A strong magnetic field reported by Opher et al in the Dec. 24, 2009, issue of Nature is delineated in yellow. Image copyright 2009, The American Museum of Natural History. [larger image]


The discovery has implications for the future when the solar system will eventually bump into other, similar clouds in our arm of the Milky Way galaxy.

Astronomers call the cloud we're running into now the Local Interstellar Cloud or "Local Fluff" for short. It's about 30 light years wide and contains a wispy mixture of hydrogen and helium atoms at a temperature of 6000 C. The existential mystery of the Fluff has to do with its surroundings. About 10 million years ago, a cluster of supernovas exploded nearby, creating a giant bubble of million-degree gas. The Fluff is completely surrounded by this high-pressure supernova exhaust and should be crushed or dispersed by it.

"The observed temperature and density of the local cloud do not provide enough pressure to resist the 'crushing action' of the hot gas around it," says Opher.

So how does the Fluff survive? The Voyagers have found an answer.

"Voyager data show that the Fluff is much more strongly magnetized than anyone had previously suspected—between 4 and 5 microgauss\*," says Opher. "This magnetic field can provide the extra pressure required to resist destruction."



Sign up for EXPRESS

SCIENCE NEWS

delivery

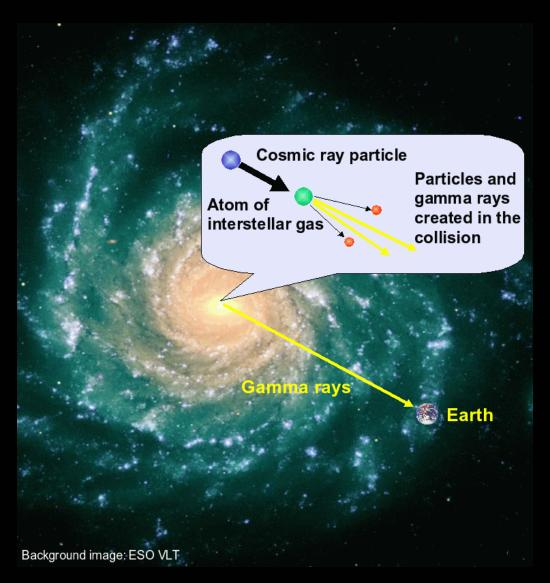
The fact that the Fluff is <u>strongly</u> magnetized means that other clouds in the galactic neighborhood could be, too.

Eventually, the solar system will run into some of them, and their strong magnetic fields could compress the heliosphere even more than it is compressed now.


Additional compression could allow more cosmic rays to reach the inner solar system, possibly affecting terrestrial climate and the ability of astronauts to travel safely through space.

#### What is Cosmic ray?

- Cosmic rays are energetic particles originating from outer space that impinge on Earth's atmosphere.
  - 89% of all the incoming cosmic ray particles are simple protons, with
  - nearly 10% being helium nuclei (alpha particles), and
  - slightly under 1% are heavier elements;
  - electrons (beta particles) constitute about 1% of galactic cosmic rays.

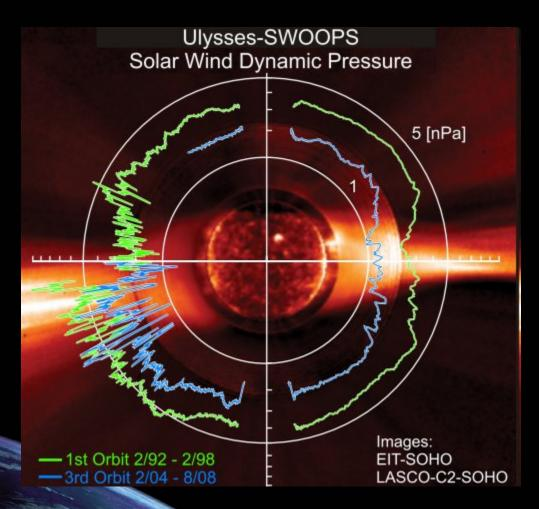


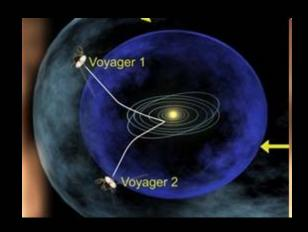
#### Heliosphere Compression



When the boundaries shrink in size and the solar wind becomes weaker, galactic cosmic rays have a much easier time gaining access into the inner solar system. In contrast, when the solar wind becomes more powerful, the boundaries inflate and galactic cosmic rays have a harder time penetrating into the solar system.

#### Solar Wind Loses Power, Hits 50-year Low

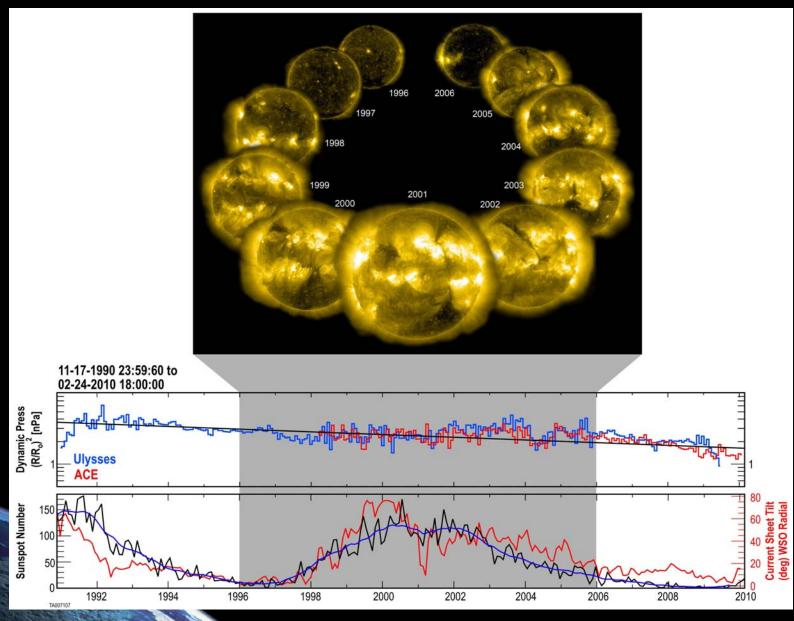




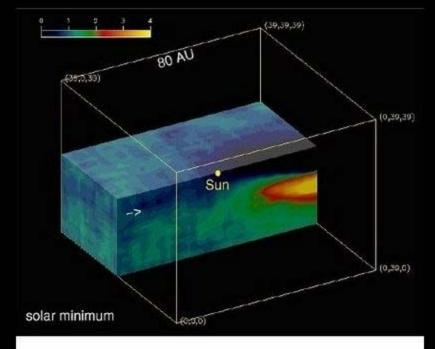
There has been a sharp decline in the sun's interplanetary magnetic field (IMF) down to only 4 nanoTesla (nT) from typical values of 6 to 8 nT," he says. "This record-low IMF undoubtedly contributes to the record-high cosmic ray fluxes."

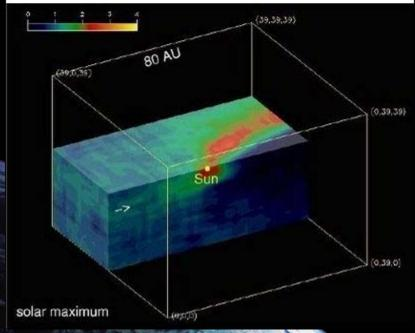
Global measurements of solar wind pressure by Ulysses. Green curves trace the solar wind in 1992-1998, while blue curves denote lower pressure winds in 2004-2008.

#### Solar Cycle



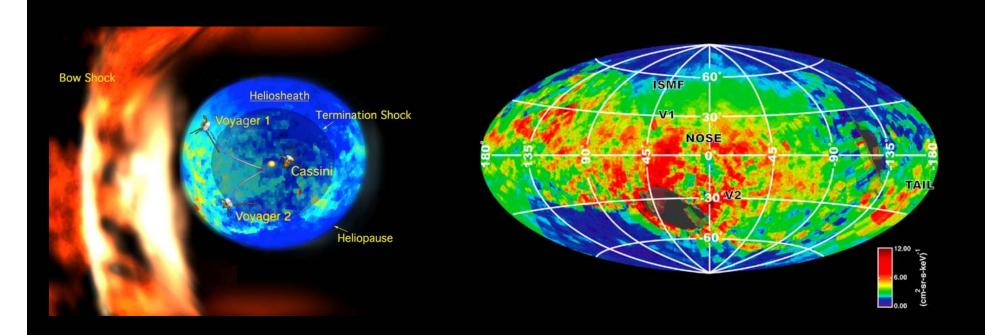
Measurements from the ACE and Ulysses spacecraft show that the force exerted by solar wind is literally falling with time.





Red and yellow areas depict high concentrations of galactic dust in our solar system. During limited solar activity (top picture) most interstellar dust can be found above or below the Sun, while at the solar maximum (bottom picture) the dust is concentrated close to the Sun in the plane of the planets orbits.

#### Cassini Measurement of ENA



NASA's Cassini spacecraft created this image of the bubble around our solar system based on emissions of particles known as energetic neutral atoms. These particles are emitted from the boundary of the heliosphere, our sun's region of influence, as solar wind interacts with the interstellar medium.

http://www.sflorg.com/cassis/missionnews/casmn111909\_01.html

#### Solar System Crossing Galactic Plane



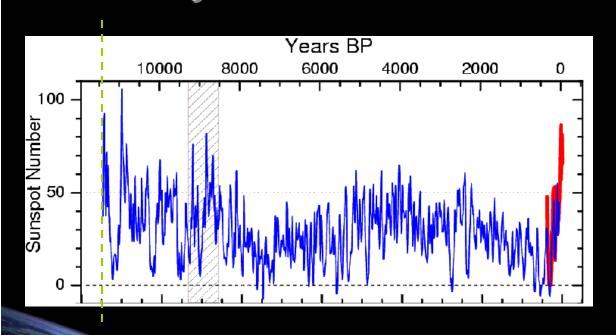
## Comet Strikes Increase as We Pass Through the Galactic Plane

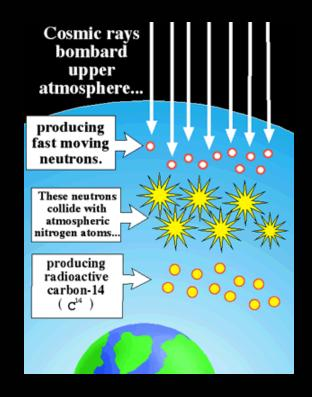


- Researchers at the Cardiff Centre of Astrobiology have built a computer model of the <u>Solar</u>System's journey around the Milky Way. Instead of making a perfectly flat orbit around the galaxy's centre, it actually bounces up and down. At times it can rise right up out of the <u>galactic plane</u> – getting 100 <u>light years</u> above – and then dip down below it. They calculated that we pass through the plane every 35 to 40 million years.
- This time period seems to match dangerous periods of impacts on Earth.
   According to the number and age of <u>craters</u> on Earth, we seem to suffer increased impacts every 36 million years. Uh oh, that's a match
- According to their calculations, the Solar System will be passing through the galactic plane in the near future, and should see an increased risk of impact. Our risk of impact could increase 10-fold.

http://www.universetoday.com/14082/comet-strikes-increase-as-we-pass-through-the-galactic-plane/

# The Sun is more active now than over the last 8000 years





$$n + N^{14} \rightarrow p + C^{14}$$

The Sun's magnetic field increased by 230 percent since 1901.


Reconstructed sunspot activity (10 year average) for the last 11,400 years based on C-14 data (blue curve) and the directly observed historical sunspot data since 1610 (red curve). The reliable C-14 data ends around the year 1900 so that the sharp increase in sunspot activity in the 20th century does not appear in the graph. The reconstruction shows clearly that a comparable period of high sunspot activity previously existed over 8000 years ago.

#### Summary

- Solar system is crossing through the galactic plane.
- Solar system is also entering local interstellar clouds with strong magnetic field and hot gases.
- Heliosphere is compressing as the solar system enters allowing more comic ray (or other highly charged particles) and dusts to enter the solar system.
- Compression produces energetic non-uniformity's in anisotropic interstellar space.
- ENA roughly along the galactic plane varies by 10% during the last six months.


#### Changes in Our Solar System


#### Pluto: 300% increase in atmospheric pressure, even as Pluto recedes further from the Sun.



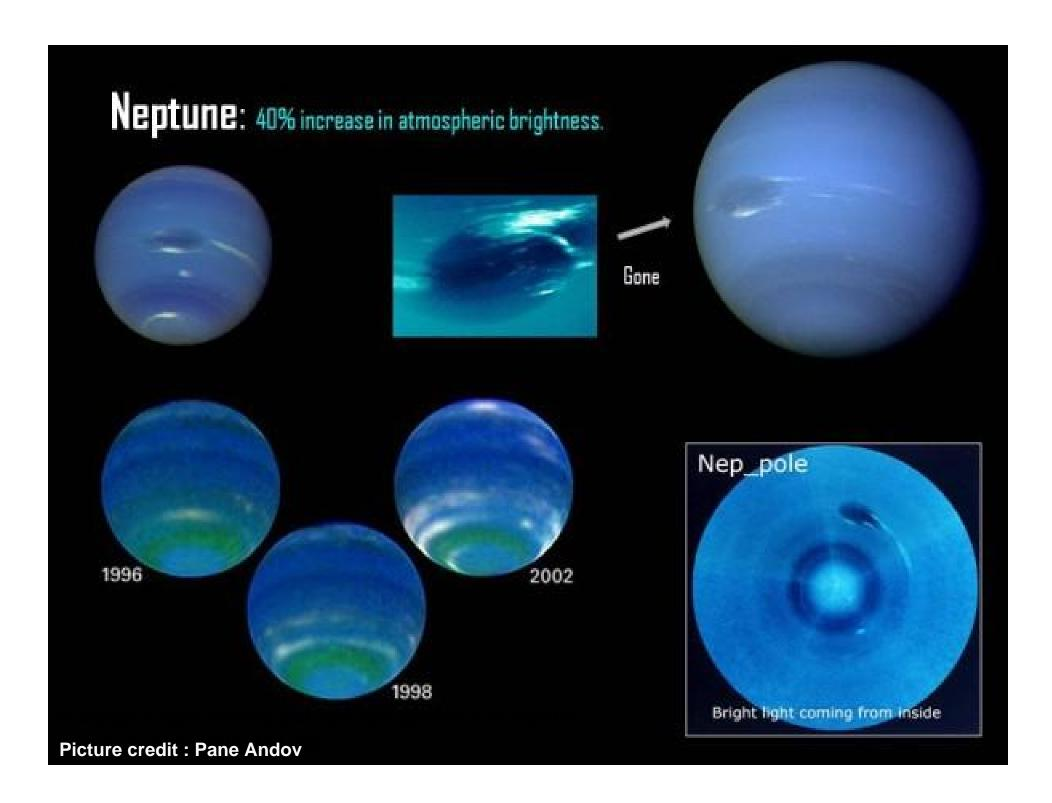
Distant Worlds: Pluto and its moons are so distant and so small, even the Hubble Space Telescope can't get clear resolution of them.





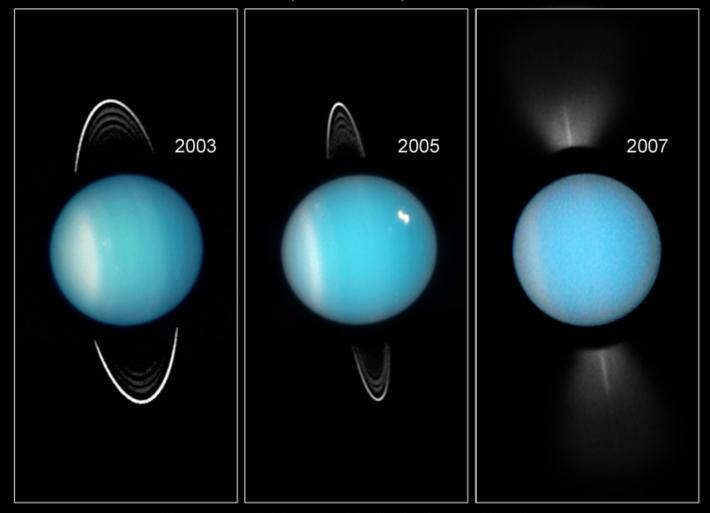


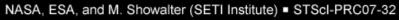
 A comparison of the maps shows that Pluto's brightness has changed between 1994 and 2003. The northern pole is brighter and the southern hemisphere is darker. Summer is approaching Pluto's north pole, and this may cause surface ices to melt and refreeze in the colder shadowed portion of the planet.



#### Uranus: "Really big, big changes" in brightness, increased global cloud activity

Uranus ■ Hubble Space Telescope ACS/HRC WFPC2

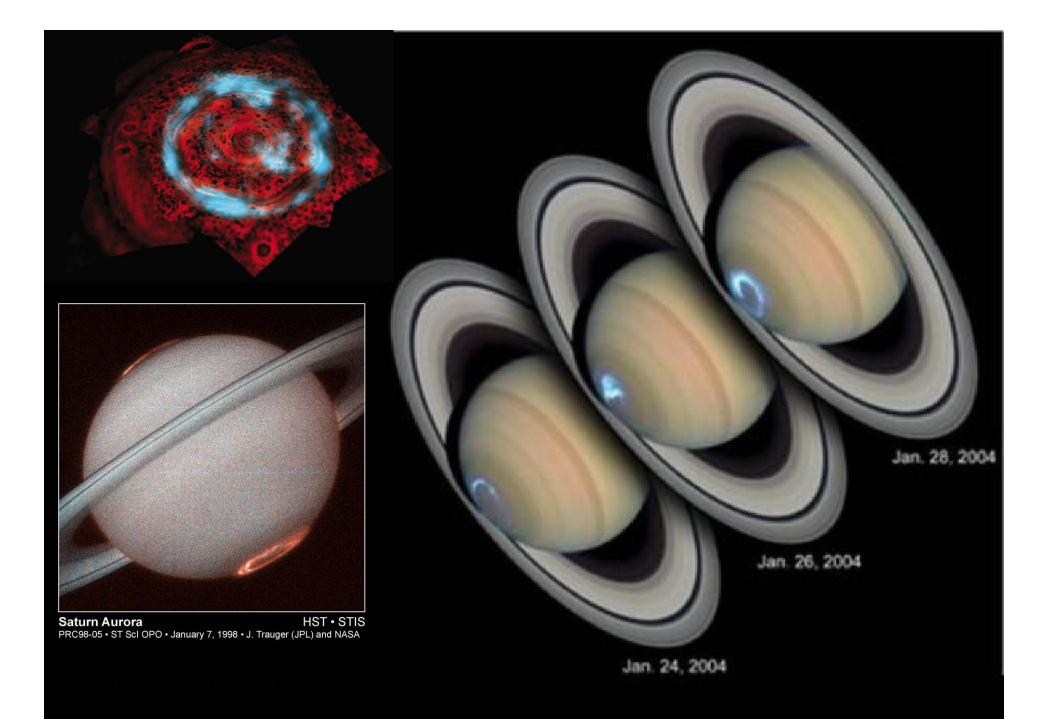




Dolginov Sh.Sh. Magnetic fields of Uranus and Neptune : a look from the Earth. // Geomagnetism and aeronomy.33, N 2, 1993. 1-22.

Picture credit : Pane Andov





#### Jupiter: Over 200% increase in brightness of surrounding plasma clouds

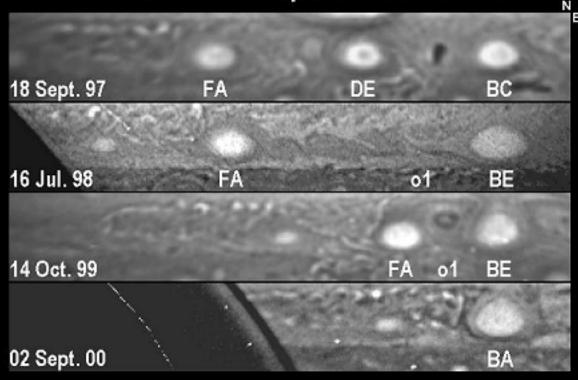




#### Jupiter's Red Spots Hubble Space Telescope • Advanced Camera for Surveys


#### Jupiter Warming

#### **HST- WFPC2 - Jupiter White Ovals**



- Between 1998 and 2000, three White Ovals (giant vortices) on Jupiter merged and formed a new oval, approximately the size of Earth. Initially, it was white but it turned brown and then red in 2005. The official name of the red spot is "Oval BA" although it's more popular nickname "Red Spot Jr" has considerably more cachet.
- on Jupiter, the sun's energy is only 4% of the level we receive on earth, nowhere near enough to fuel its turbulent, planet-sized storms. Jupiter radiates into space more than twice the heat it absorbs from the sun.

#### Mars: "Global Warming." huge storms and the disappearance of polar ice



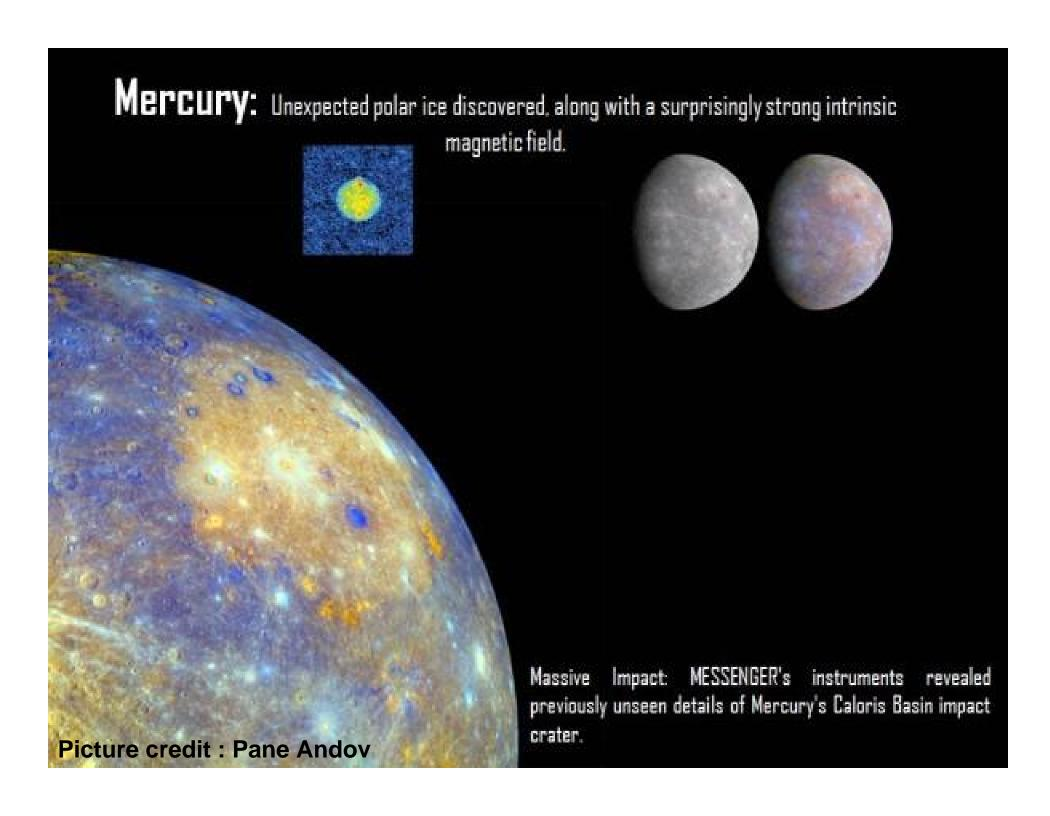
Mars • Global Dust Storm Hubble Space Telescope • WFPC2

NASA, J. Bell (Cornell University), M. Wolff (SSI), and the Hubble Heritage Team (STScI/AURA) • STScI-PRC01-31

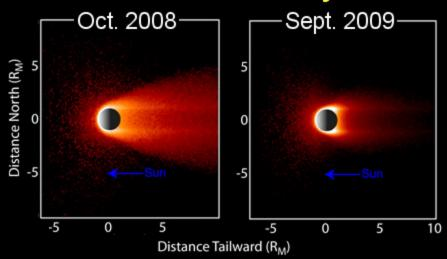


A series of Martian atmosphere transformations increasing its biosphere quality. In particularly, a cloudy growth in the equator area and an unusual growth of ozone concentration.

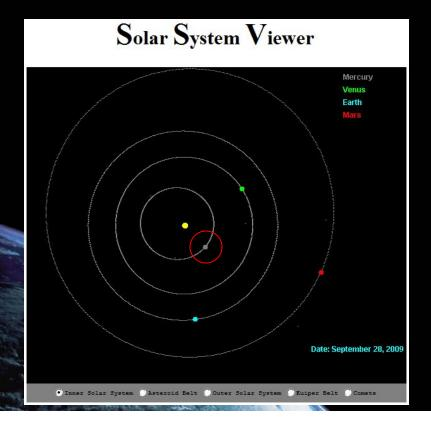


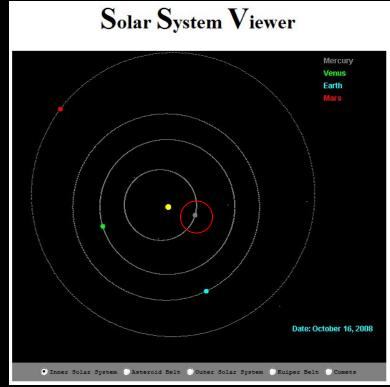


#### Sodium in Mercury's Tail



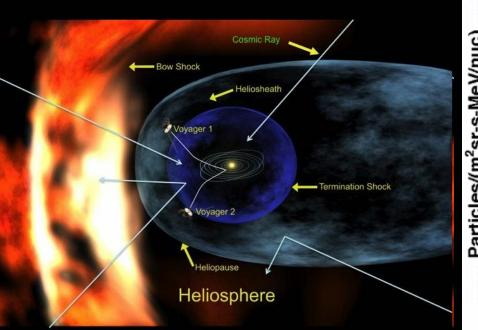
Ion sputtering occurs when ions from the solar wind or Mercury's magnetosphere impact the surface, "knocking off" atoms and molecules. Meteoroid vaporization occurs when incoming meteoroids, generally small dust particles, impact Mercury's surface at high speeds, causing the surface material to vaporize.

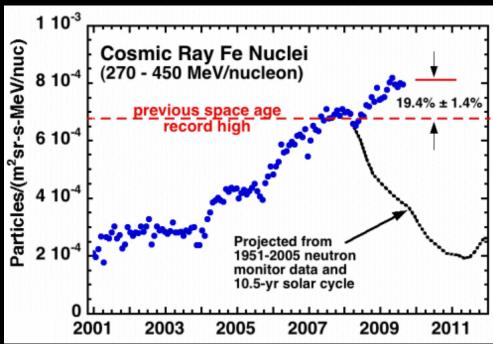




# Effect on the Earth

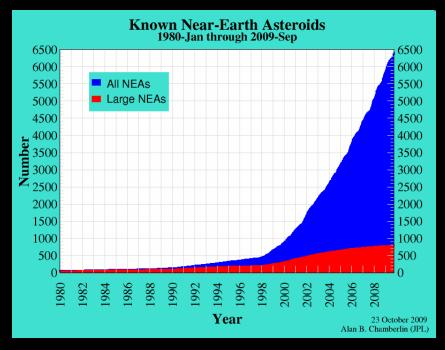
## Earth sees increasing cosmic Ray and it is exceeding the space age record





Cosmic rays can seriously damage DNA. If DNA damage cannot be repaired by the cell, the cell could die. If the damage is copied into more cells, then a mutation could occur. Exposure to large amounts of cosmic rays could increase the risks for cancer, cataracts and neurological disorders. Long term exposure to cosmic rays, or short intense bursts, could affect the evolution of life on Earth.

## Increase in interstellar dust grain, fireballs & meteor showers





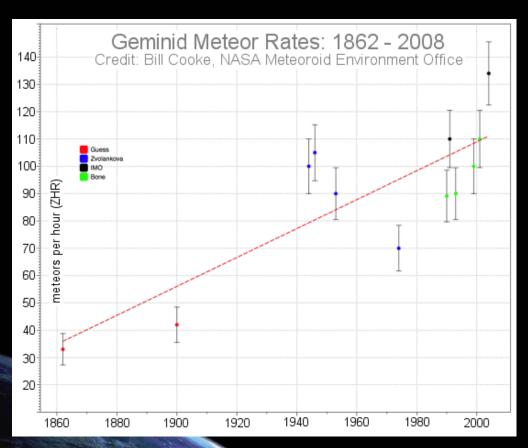
The number of interstellar dust grains increased from four per day, per meter in 1997 to 12 per day in 2000, Landgraf said. The results were announced earlier this month. He expects the rate to stay constant until 2005, and then increase by another factor of 3 prior to 2013.





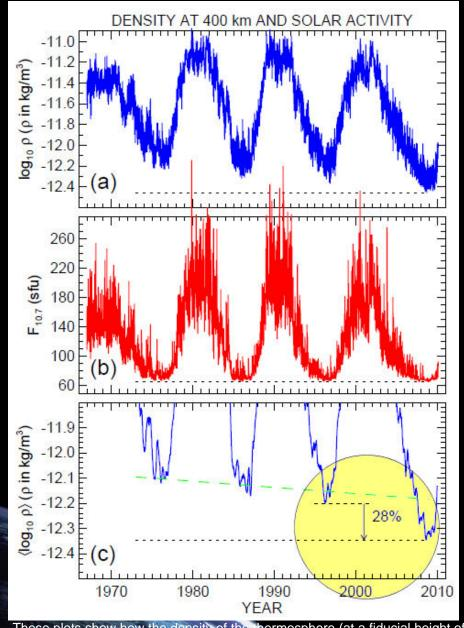
More fireballs & Meteor showers

#### Increasing Meteor Rates



This strong showing continues <u>a recent</u> trend of intensifying Geminids that could lead to a regular "super-shower" in the years ahead.

www.spaceweather.com



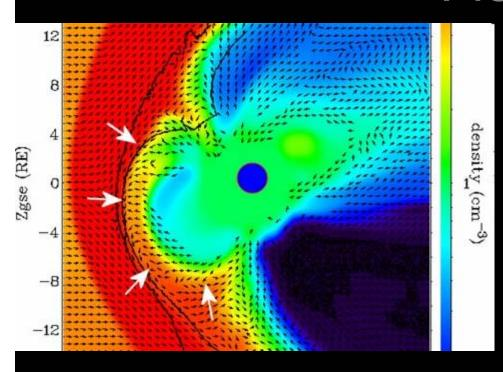
## A Puzzling Collapse of Earth's Upper Atmosphere

July 15, 2010: High above Earth's surface where the atmosphere meets space, a rarefied layer of gas called "the thermosphere" recently collapsed and now is rebounding again.

"This is the biggest contraction of the thermosphere in at least 43 years," says John Emmert of the Naval Research Lab, lead author of a paper announcing the finding in the June 19th issue of the *Geophysical Research Letters* (GRL). "It's a Space Age record."

These plots show how the density of the hermosphere (at a fiducial height of 400 km) has waxed and waned during the past four solar cycles. Frames (a) and (c) are density; frame (b) is the sun's racio intensity at a wavelength of 10.7 cm, a key indicator of solar activity. Note the yellow circled region. In 2008 and 2009, the density of the thermosphere was 28% lower than expectations set by previous solar minima. Credit: Emmert et al. (2010), Geophys. Res. Lett., 37, L12102.

## A Giant Breach in Earth's Magnetic Field



December 16, 2008

NASA's five THEMIS spacecraft have discovered a breach in Earth's magnetic field ten times larger than anything previously thought to exist. Solar wind can flow in through the opening to "load up" the magnetosphere for powerful geomagnetic storms. But the breach itself is not the biggest surprise. Researchers are even more amazed at the strange and unexpected way it forms, overturning long-held ideas of space physics.



#### Earth's Magnetic Field Impact Climate



your portal to space

SPACE WIRE

#### The earth's magnetic field impacts climate: Danish study

COPENHAGEN, Jan 12 (AFP) Jan 12, 2009
The earth's climate has been significantly affected by the planet's magnetic field, according to a Danish study published
Monday that could challenge the notion that human emissions are responsible for global warming.

"Our results show a strong correlation between the strength of the earth's magnetic field and the amount of precipitation in the tropics," one of the two Danish geophysicists behind the study, Mads Faurschou Knudsen of the geology department at Aarhus University in western Denmark, told the Videnskab journal.

He and his colleague Peter Riisager, of the Geological Survey of Denmark and Greenland (GEUS), compared a reconstruction of the prehistoric magnetic field 5,000 years ago based on data drawn from stalagmites and stalactites found in China and Oman.

The results of the study, which has also been published in US scientific journal Geology, lend support to a controversial theory published a decade ago by Danish astrophysicist Henrik Svensmark, who claimed the climate was highly influenced by galactic cosmic ray (GCR) particles penetrating the earth's atmosphere.

Th 9-5 Spo

Do

Climate CO2Eart

Be to to to

for Clai

Go

- "Our results show a strong correlation between the strength of the earth's magnetic field and the amount of precipitation in the tropics," one of the two Danish geophysicists behind the study
- "If changes in the magnetic field, which occur independently of the earth's climate, can be linked to changes in precipitation, then it can only be explained through the magnetic field's blocking of the cosmetic rays," he said.

Svensmark, H. et al. 2007. Experimental evidence for the role of ions in particle nucleation under atmospheric conditions. *Proceedings of the Royal Society A*. 463 (2078): 385-396.

### **UCLA** Newsroom

Home

#### **All Stories**

- All Stories
- > Featured News
- News Releases
- > Advisories
- Images
- > Video

Research

Health Sciences

Arts & Humanities

Student Affairs

Academics & Faculty

UCLA News Week


Campus News

- Images
- Video
- Blogs

UCLA Newsroom > All Stories > News Releases

## Scientists discover surprise in Earth's upper atmosphere

By Stuart Wolpert | September 09, 2009



Heejeong Kim and Larry Lyons

UCLA atmospheric scientists have discovered a previously unknown basic mode of energy transfer from the solar wind to the Earth's magnetosphere. The research, federally funded by the National Science Foundation, could improve the safety and reliability of spacecraft that operate in the upper atmosphere.

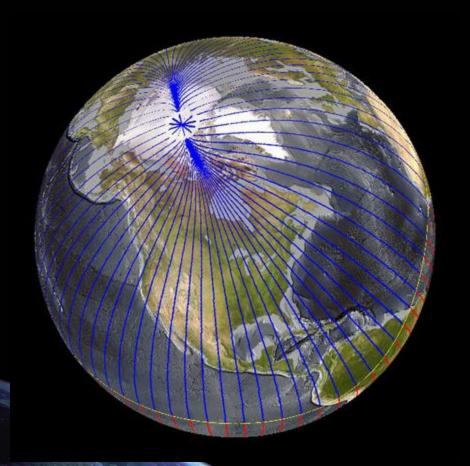
"It's like something else is heating the atmosphere besides the sun. This discovery is like finding it got hotter when the sun went down," said Larry Lyons, UCLA professor of atmospheric and oceanic sciences and a co-author of the research, which is in press in two companion papers in the Journal of Geophysical Research.

The sun, in addition to emitting radiation, emits a stream of ionized particles called the solar wind that

affects the Earth and other planets in the solar system. The solar wind, which carries the particles from the sun's magnetic field, known as the interplanetary magnetic field, takes about three or four days to reach the Earth. When the charged electrical particles approach the Earth, they carve out a highly magnetized region — the magnetosphere — which surrounds and protects the Earth.

Charged particles carry currents, which cause significant modifications in the Earth's magnetosphere. This region is where communications spacecraft operate and where the energy releases in space known as substorms wreak havoc on satellites, power grids and communications systems.

# North Magnetic Pole Moving Due to Core Flux



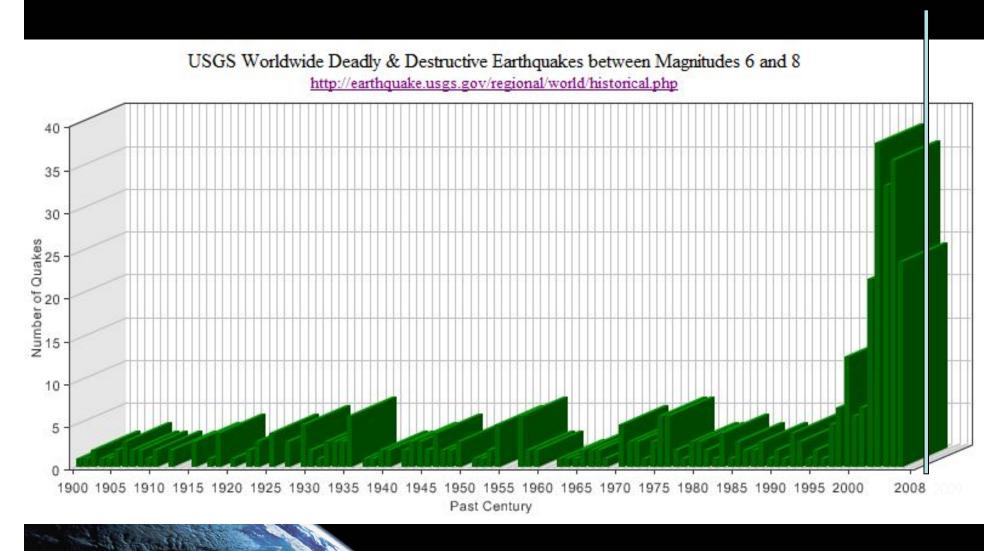
Earth's north magnetic pole is racing toward Russia at almost 40 miles (64 kilometers) a year due to magnetic changes in the planet's core, new research says.

The core is too deep for scientists to directly detect its magnetic field. But researchers can infer the field's movements by tracking how Earth's magnetic field has been changing at the surface and in space.

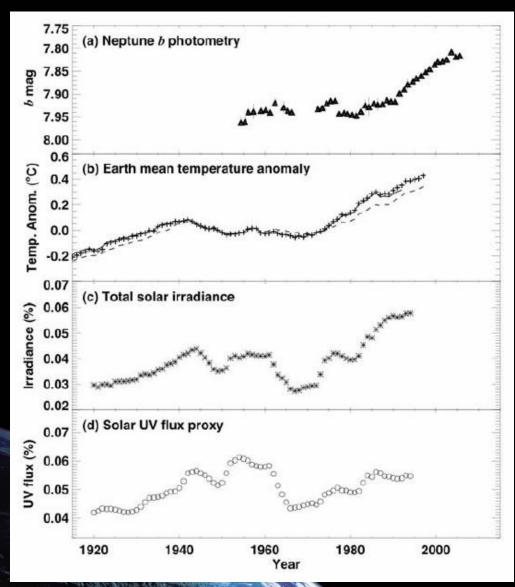
Now, newly analyzed data suggest that there's a region of rapidly changing magnetism on the core's surface, possibly being created by a mysterious "plume" of magnetism arising from deeper in the core.

http://www.sciencedaily.com/releases/2005/12/051209113513.htm

### Earth sees an increase in destructive earthquake



# Earth's temperature fluctuation is happening in correlation with Neptune's flux intensity



Photometry: the measurement of the flux or intensity of an astronomical object's electromagnetic radiation

**Minimum Distance from Earth:** 4.3 billion km (2.68 billion miles) ~ it takes 4 hours for light to travel to earth.

H. B. Hammel, G.W. Lockwood, "Suggestive correlations between the brightness of Neptune solar variability, and Earth's temperature,"

Geophys. Res. Lett., 34, L08203



©www.extremeinstability.com

### Noctilucent clouds

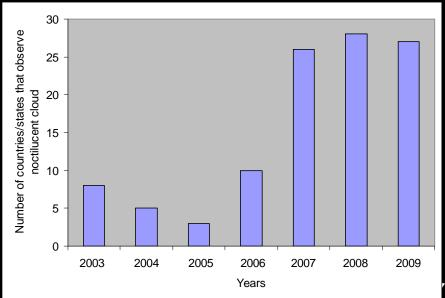


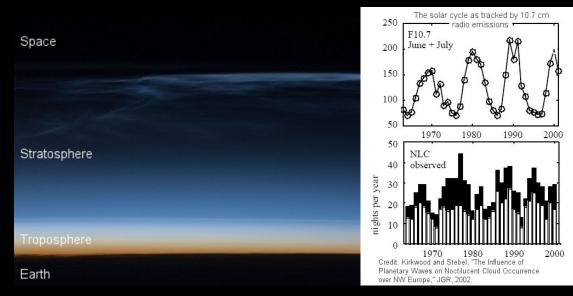
Noctilucent clouds, are tenuous cloud-like phenomena that are the "ragged-edge" of a much brighter and pervasive polar cloud layer called polar mesospheric clouds in the upper atmosphere, visible in a deep twilight. They are made of crystals of water ice. The name means roughly night shining in Latin. They are most commonly observed in the summer months at latitudes between 50° and 70° north and south of the equator.

 Highly reflective (i.e. highly conductive) in the frequency ranges from 50 MHz to 1 GHz

There is evidence that the relatively recent appearance of noctilucent clouds, and their gradual increase, may be linked to <u>climate</u> change.

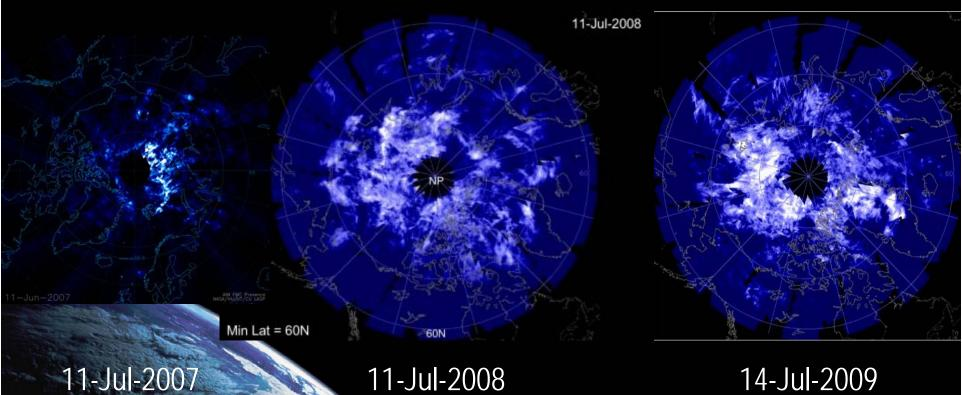
Thomas, GE; Olivero, J (2001). "Noctilucent clouds as possible indicators of global change in the mesosphere". *Advances in Space Research* **28** (7): 939–946.





# Increasing Noctilucent cloud activity

http://www.sciencedaily.com/releases/2009/12/091215192216.htm



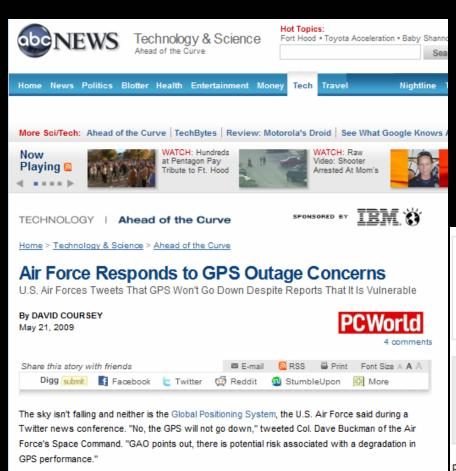


### Incoming **Space Rocks** Now Classified

Community

"The fireball data from military or surveillance assets have been of critical importance for assessing the impact hazard," said David Morrison, a Near Earth Object (NEO) scientist at NASA's Ames Research Center. He noted that his views are his own, not as a NASA spokesperson.

http://www.space.c om/news/090610militaryfireballs.html





A government watchdog group warns that the global positioning system (GPS) is vulnerable. (ABC News Photo Illustration)

"The issue is under control. We are working hard to get out the word. The issue is not whether GPS will stop working. There's only a small risk we will not continue to exceed our performance standard," the Air Force official said.

The tweet forum marked the first time Space Command has used its Twitter page for a scheduled forum. During the session, held Wednesday afternoon, the Air Force sought to allay fears raised by a Government Accounting Office report critical of its management of the GPS program.

# Predicted GPS Outage from 2010-2014

The GAO report predicated only an 80 percent likelihood the Air Force would be able to maintain 24-satellite constellation the full over a period between 2010 and 2014. Going below 24 satellites could result in lower GPS performance, GAO said.

#### From Our Partners

- · Palm Pre: Shortages Ahead?
- . Dash, Yahoo bring local search to GPS device
- Palm Pre Hits Stores on June 6
- Elgan: Will AT&T let 'emerging devices' emerge

#### From ABC News

- · Cops May Have Free Hand to Track You
- · When Lovers' Quarrels Go High-Tech
- . 'Text-ual Harassment': A New Way to Stalk?

"Agree w/ GAO thr's a potential risk, but GPS isn't falling out of the sky--we have plans 2 mitigate risk & prevent a gap," the Air Force officials said, in the clipped 140-character cadence of Twitter conversation.

The GAO report predicated only an 80 percent likelihood the Air Force would be able to maintain the full 24-satellite constellation over a period between 2010 and 2014. Going below 24 satellites could result in lower GPS performance, GAO said.

The danger of a GPS outage, though small, exists if the Air Force is unable to improve its satellite replacement

program. Currently years behind, Space Command says it has plans to launch enough satellites to keep the constellation above the 24-satellite threshold.

"We have 30+ satellites on orbit now. We'll launch another in Aug 09, and again early 10. Going below 24 won't happen," the Air Force said, counting on an improvement in its ability to get satellites into space.

"We definitely need to keep this in perspective. Since 1995, GPS has never failed to exceed performance standards."

Delays in the \$5.8 billion program have occurred for a variety of reasons, the GAO report stated.

Among them is consolidation among companies that supply GPS hardware to the Air Force.

1 | 2 | NEXT >

#### guardian.co.uk News | Sport | Comment | Culture | Business | Money | Life & style | Travel | Environment News > Technology > GPS GPS system 'close to breakdown' Comments (87) **b** Buzz up! Network of satellites could begin to fail as early as 2010 8 Digg it (22) Bobbie Johnson, San Francisco 💷 🔽 < 🎏 g guardian.co.uk, Tuesday 19 May 2009 10.32 BST Article history A larger | smaller Technology It has become one of the staples of modern, hi-tech life: using satellite GPS · Space technology navigation tools built into your car or mobile phone to find your way from Mobile phones A to B. But experts have warned that the system may be close to Science breakdown. Satellites US government officials are concerned that the quality of the Global Positioning System (GPS) could begin to deteriorate as early as next year, resulting in regular blackouts and failures – or even dishing out inaccurate directions to millions of people worldwide. The warning centres on the network of GPS satellites that constantly orbit the planet and beam signals back to the ground that help pinpoint your position on the Earth's surface. The satellites are overseen by the US Air Force, which has maintained the GPS network since the early 1990s. According to a study by the US government accountability office (GAO), mismanagement and a lack of investment means that some of the crucial GPS satellites could begin to fail as early as next year. "It is uncertain whether the Air Force will be able to acquire new satellites in time to maintain current GPS service without interruption," said the report, presented to Congress. "If not, some military operations and some civilian users could be adversely affected." The report says that Air Force officials have failed to execute the necessary steps to keep the system running smoothly.



http://www.telegraph.co. uk/science/sciencenews/7204617/Stronger -radiation-from-the-Sunwill-cause-sat-navs-tofail-scientists-warn.html



- Researchers found passengers faced the "hazard" of space radiation, which created unhealthy levels of exposure while flying at 'typical cruise altitudes' of 40,000 feet.
- Nasa scientists believe
  the earth is facing
  danger from a once-ina-century "solar flare", a
  disturbance on the Sun's
  surface that could cause
  geomagnetic storms on
  this planet.

http://www.telegraph.co.uk/science/space/8102629/Airline-frequent-fliers-radiation-poisoning-risks-from-space-solar-flare-storm-activity.html

### **WIRED SCIENCE**

**NEWS FOR YOUR NEURONS** 



### Telegraphs Ran on Electric Air in Crazy 1859 Magnetic Storm

By Alexis Madrigal ☑ September 2, 2009 | 6:44 pm | Categories: Space, Tech

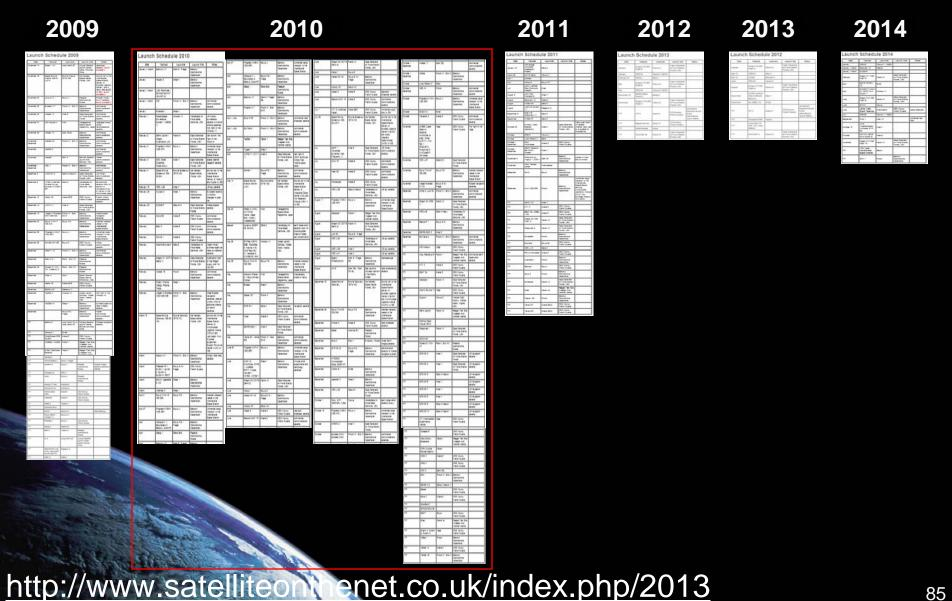


On Sept. 2, 1859, at the telegraph office at No. 31 State Street in Boston at 9:30 a.m., the operators' lines were overflowing with current, so they unplugged the batteries connected to their machines, and kept working using just the electricity coursing through the air.

On Sept. 2, 1859, at the telegraph office at No. 31 State Street in Boston at 9:30 a.m., the operators' lines were overflowing with current, so they unplugged the batteries connected to their machines, and kept working using just the electricity coursing through the air

http://www.wired.com/wiredscience/2009/09/telegraphs-ran-on-electric-air-in-crazy-

### Public Domain Information on Number of Satellites Launched Between 2009 - 2014



Have Your Say In Pictures Country Profiles

SITES SPORT WEATHER ON THIS DAY

> Languages TIẾNG VIỆT

INDONESIA

Home News Sport Radio TV Weather Languages

Low graphics | Accessibility help

#### BBC Watch One-Minute World News

Page

UK



News services Your news when you want it



Last Updated: Tuesday, 27 March 2007, 12:53 GMT 13:53 UK E-mail this to a friend Printable version

#### Burma's new capital city unveiled

By Jonathan Head BBC News, Naypyidaw

Burma's military rulers have been showing off their new capital for the first time to the outside world.

The new city, called Naypyidaw, or Abode of Kings, is being built about 460km (300 miles) north of the old capital, Rangoon.



Journalists caught a rare glimpse of Burma's military Until now few outsiders were leader Than Shwe

allowed to go there, but the foreign media has been invited to the capital to watch the huge Armed Forces Day parade.

However, it is still not clear why the generals have moved

The rutted and overcrowded roads of Burma suddenly give way to smooth eight-lane motorways as you approach the new capital.

Naypyidaw is being built on a vast and extravagant scale in hundreds of square kilometres of tropical scrubland.

EDITORS' BLOG Shining new buildings rise out of tropical scrub like a mirage, separated by miles of broad highways and boulevards.

Hardline message



In pictures: Capital on parade

#### VIDEO AND AUDIO NEWS

Rare video images from inside Burma

Watch

#### BURMA: BATTLE FOR DEMOCRACY

#### KEY STORIES

- Obama urges Burma to free Suu Kyi
- Burma's Suu Kyi in diplomat
- Suu Kyi detention appeal rejected
- Anger greets Suu Kyi conviction

#### FEATURES AND ANALYSIS



Burma conundrum How do you pressure the military junta?

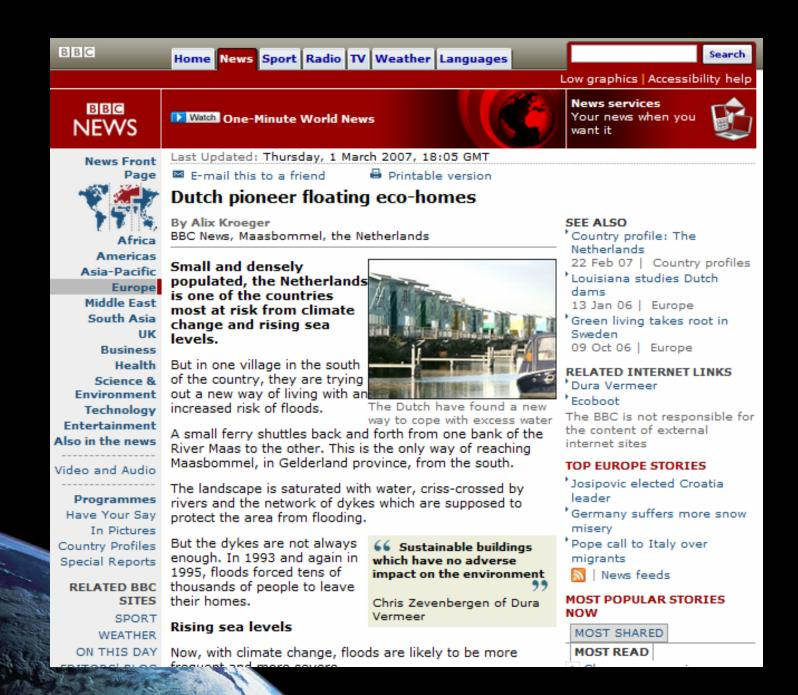
- Burma's junta unlikely to buckle
- UN chief gambles on breakthrough
- Overview of Burma sanctions
- Choices facing Burma's military
- In pictures: Burma's tunnel network

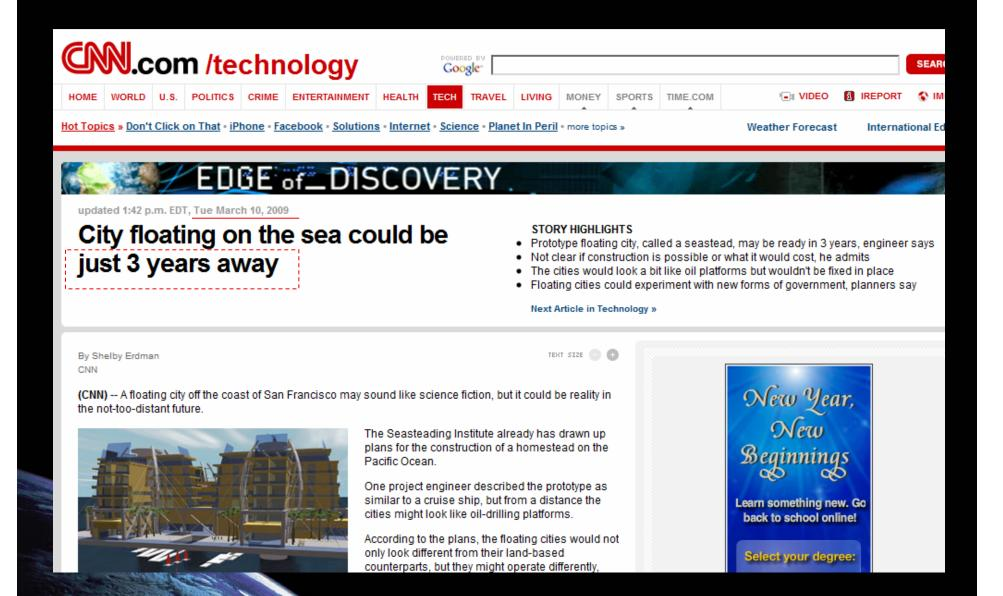
#### VIDEO



Suu Kvi on life under house arrest Watch

Profile: Aung San





### Inside Norway's underground military HQ



22 September 2010 Last updated at 01:55 ET

In November, Norway will officially move its military command base to its former Cold War complex in Bodo inside the Arctic Circle.

As Russia is strengthening its armed presence on the other side of their shared border, there is no better illustration of the militarisation of the Arctic, and of its serious strategic value for Norway.

The BBC's Paul Henley has been given exclusive access to the underground Norwegian headquarters.

 In November, Norway will officially move its military command base to its former Cold War complex in Bodo inside the Arctic Circle.

# Russia is building 5,000 underground bunkers to be completed in 2012



- Nearly 5,000 new emergency bomb shelters will be built in Moscow by 2012 to save people in case of potential attacks.
- Moscow authorities say the measure is urgent as the shelters currently available in the city can house no more that half of its population.

## Future Earth Changes Summary

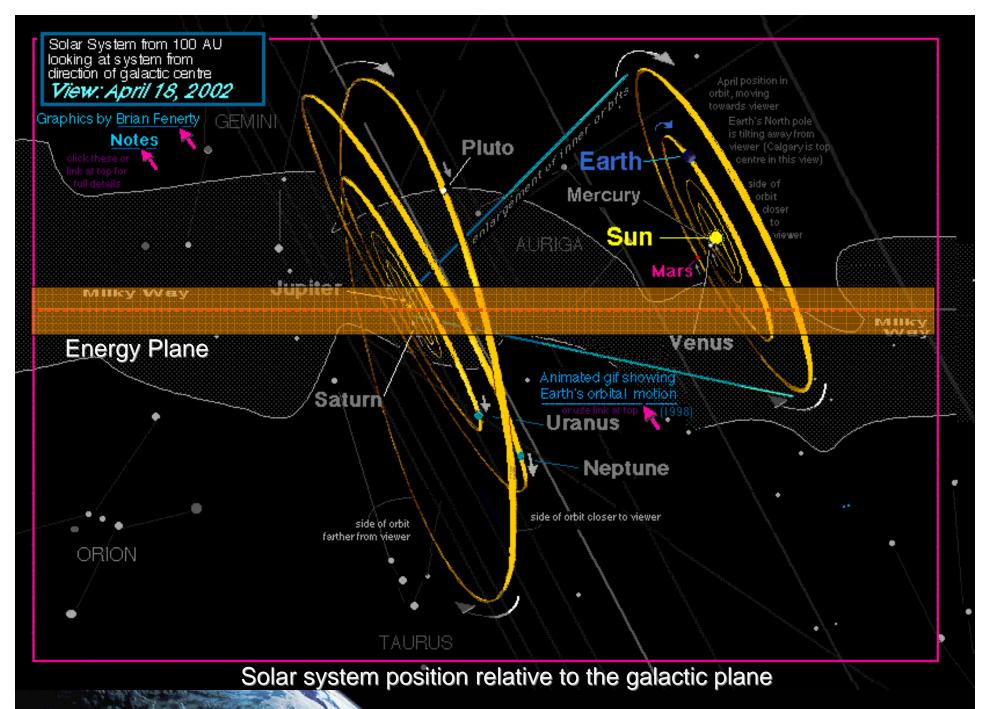
- Decreasing solar wind pressure
- Increasing interstellar dust
- Increasing cosmic ray link to cloud formation
- More active Sun
- Leak in Earth's Magnetosphere
- Major solar eruption ~ 2010 2017
  - Earthquake
  - Severe weather
  - More comets & asteroid
  - More dust entering our solar system
  - Power disruption
- At solar maximum
  - Magnetic pole reversal ~ 2013
  - Potential power disruption

### Conclusions

- All of information IS in the public domain
- The solar system is traveling into the plane of milky way containing large amount of energy.
- The Sun's heliosphere is strongly interacting with the galactic plane.
- Climate change is happening to all planets in our solar system.
- The solar activity interacts with the planets and energy from outside the solar system.
- The sun is expected to have strong activity and will result in major events on earth during the next solar maximum.

## Connections among Planets & the Sun

- Summary of the current space weather situation
- Solar Dynamic interaction between the Sun and earth
- Planetary alignment



# Summary for Earth changes


- Increase in Cosmic ray
- Increase in Cosmic dust
- Increase in meteor shower rate and space rocks
- Rapid shift in Earth magnetic field
- Giant breach in Earth's magnetic field
- Collapse in Earth upper atmosphere
- More rain & floods
- More earthquake occurred on new fault zone

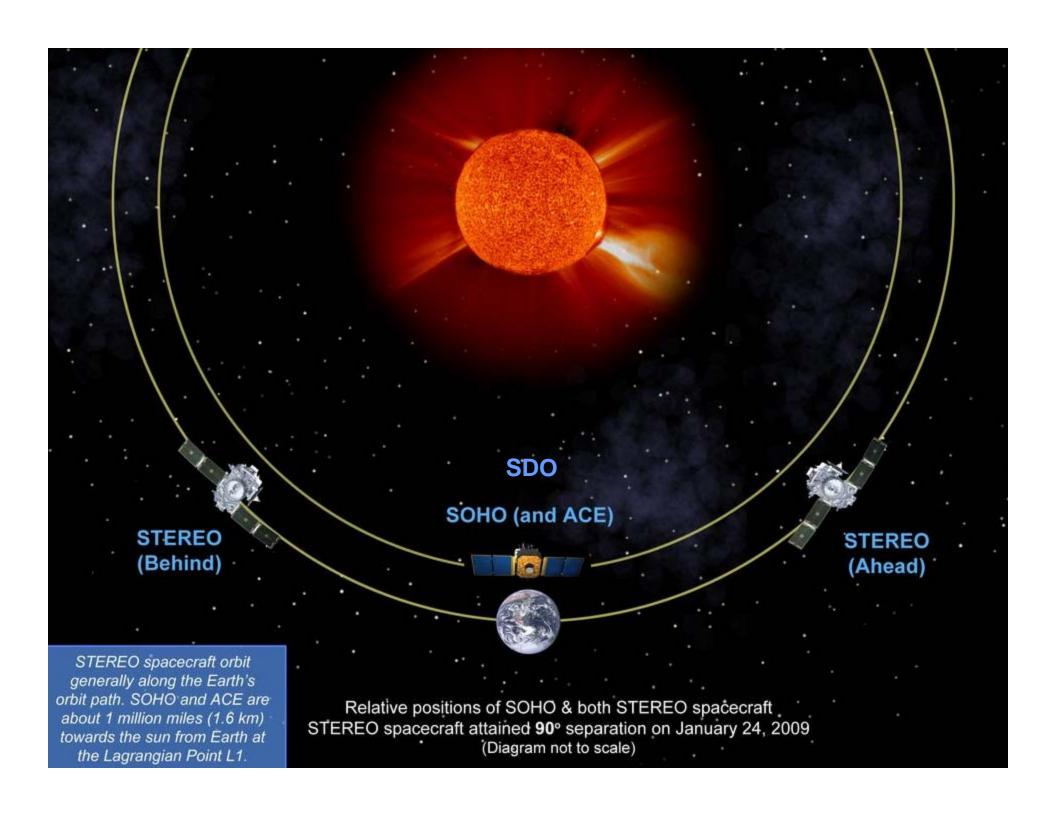
# Solar Dynamic – interaction between the Sun and earth

- Solar Cycle
- Connections with Earthquake and climate disruptions
- Solar activities & climate change predictions

### The Sun

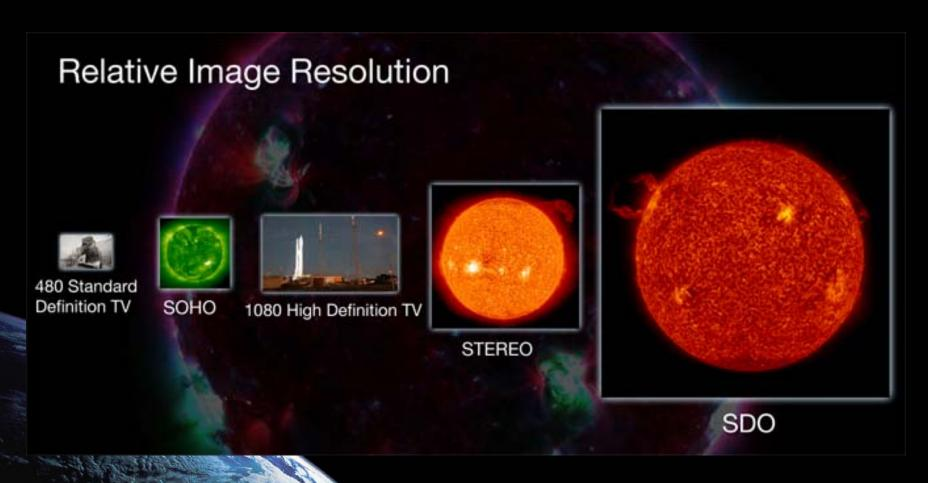
- Account for 99.86% of the Solar system's mass.
- Diameter: 109 x Earth
- Mass: 332,900 x Earth
- Surface temperature ~
   5,778 K
- Composition by mass
  - Hydrogen: 73.46%
  - Helium: 24.85%
  - Oxygen : 0.77%
- Solar Magnetic Activity Cycle



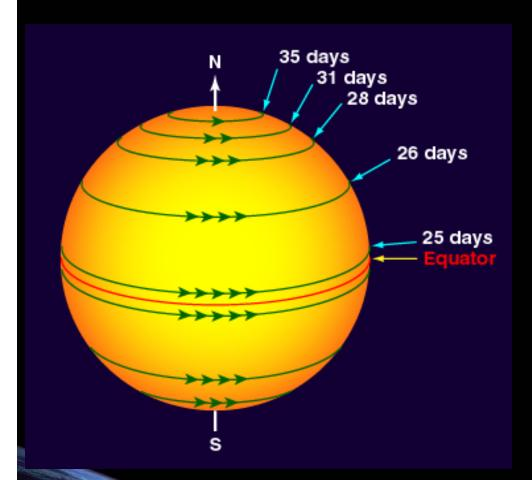


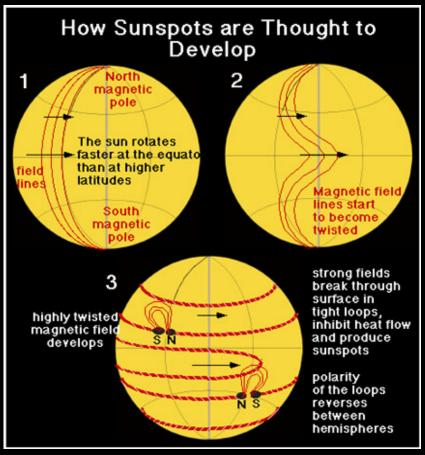
# Main Satellite that are used to observe the Sun

SOHO, STEREO, SDO, ACE



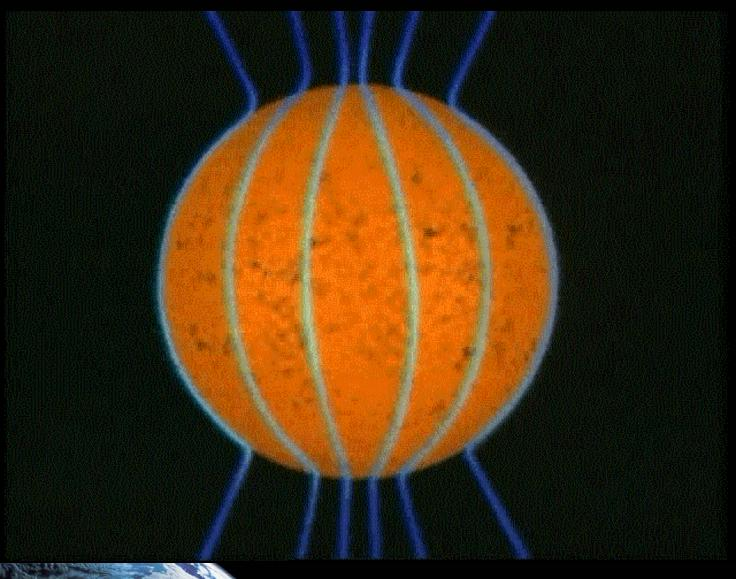
## Solar Rotation



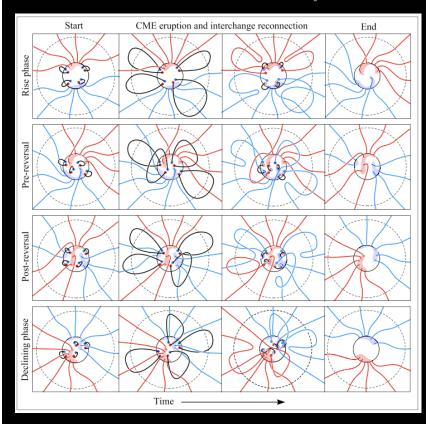


Sun is made of a gaseous plasma and is not a solid body, it does not rotate at the same speed at all places. Specifically, near the poles the surface rotates in around 35 days, but near its equator the Sun rotates about every 25 days. This is called differential rotation. This process leads to stretching and stressing of the Sun's magnetic field, creating heat, intense active regions, and solar blasts of charged particles.

# Sun's Magnetic Field Cycle



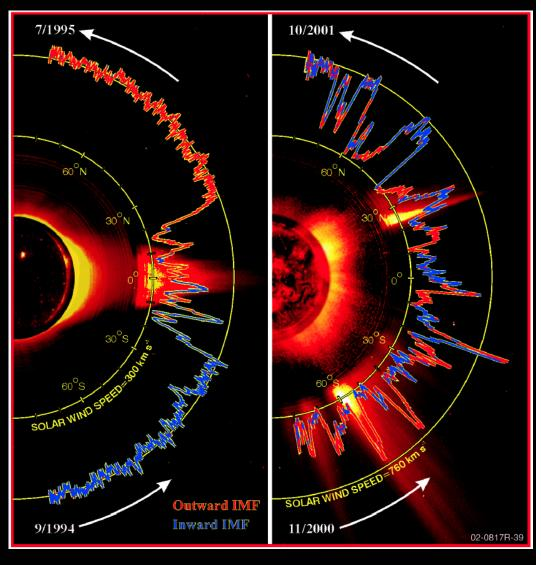
### Solar Wind Speed During Magnetic Pole Reversal




Sun magnetic pole reversal process

During the solar pole reversal, the heliosphere will be altered for a short period of time.

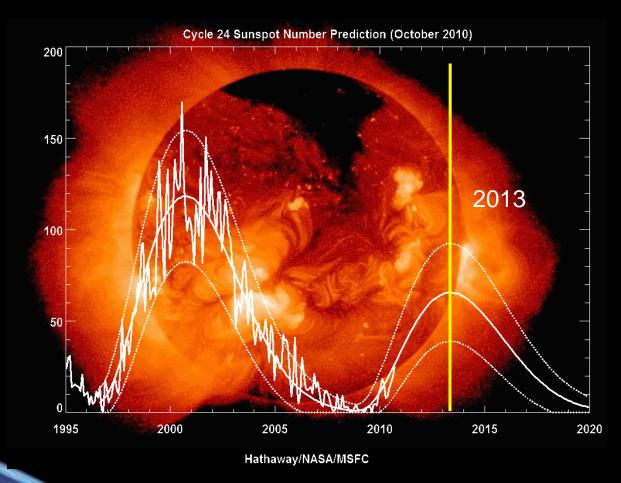
Owens et al., 2006



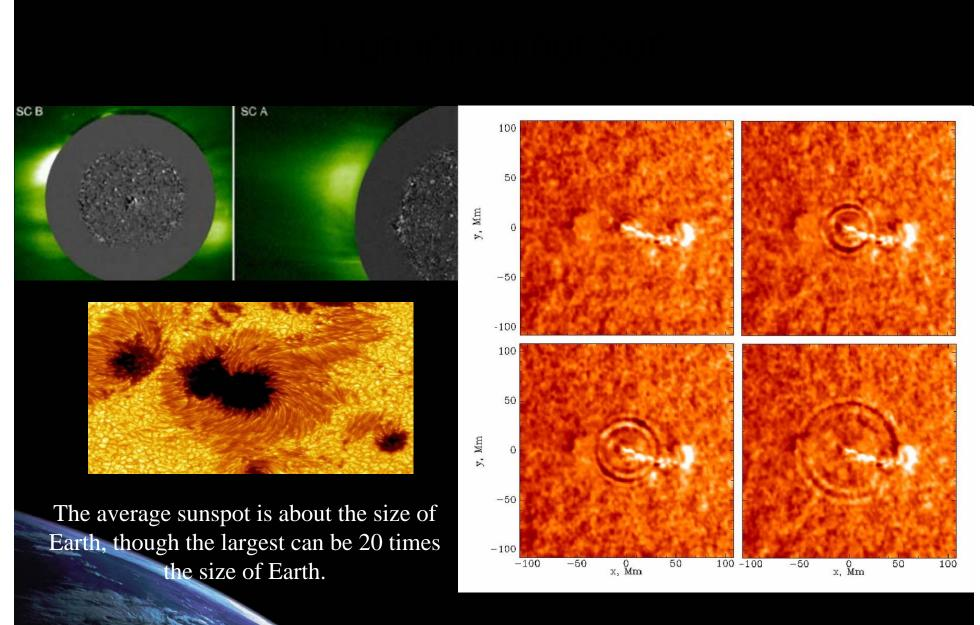
# Solar Activity Cycle



# Solar Cycle 24



the solar cycle vary greatly in magnitude and duration from cycle to cycle as they depend on the position and tilt of each planet and its conductance presented for this electron flow



The technical name is "fast-mode magnetohydrodynamical wave," or "MHD wave" for short.

### Corona Mass Ejections (CMEs)



CMEs are large Scale magneto-plasma structures (storms) that erupt from the Sun and propagate through the interplanetary medium with speeds ranging from few Km S-1 to more than 3000 Km S-1.


CMEs are large solar storms that can blast out a cloud of billions of tons of particles at over two million Km per hour. Smaller one s can occur almost any day.


CMEs originate from active regions, filament regions or from complex e.g. containing filaments and active regions.

When CMEs occurs the closed magnetic structures are flown off, which expand into the inner heliosphere following a CME, the coronal near the sun restructures itself, producing post eruption arcades or flare loops.

CMEs originating on the visible solar disk are known as Earth directed CMEs and reaches to Earth within 1 to 3 days.

### CME Video

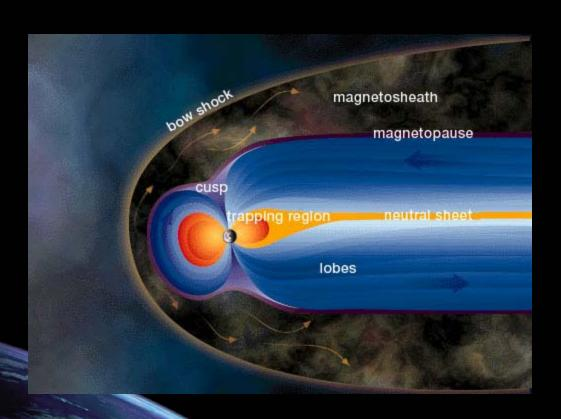




**LASCO** (Large Angle Spectrometric Coronagraph)

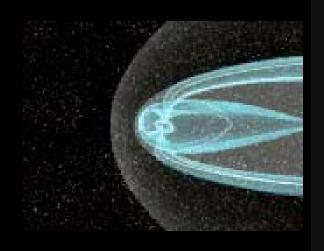
C3 images have a larger field of view: They encompass 32 diameters of the Sun. To put this in perspective, the diameter of the images is 45 million kilometers at the distance of the Sun, or half of the diameter of the orbit of Mercury.

# Earth Magnetosphere



Similar to the sun, earth also has magnetosphere that protect the planet from harmful radiation, cosmic dust, meteorite and etc.

#### CME In action



Speed of fast wind at

Earth: ~800 km/s

Speed of slow wind at

Earth: ~300 km/s

**Activity minimum:** 

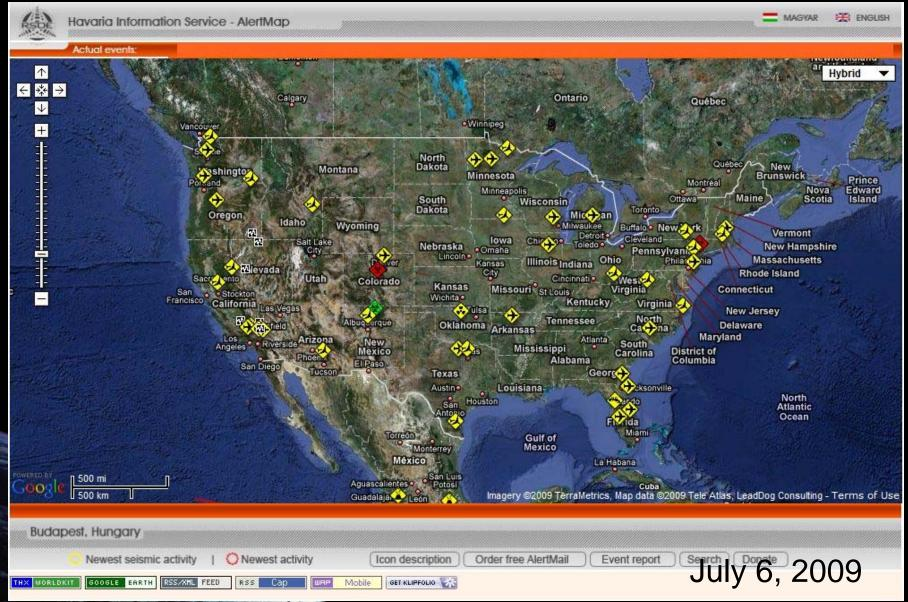
Fast wind source: polar

coronal holes.

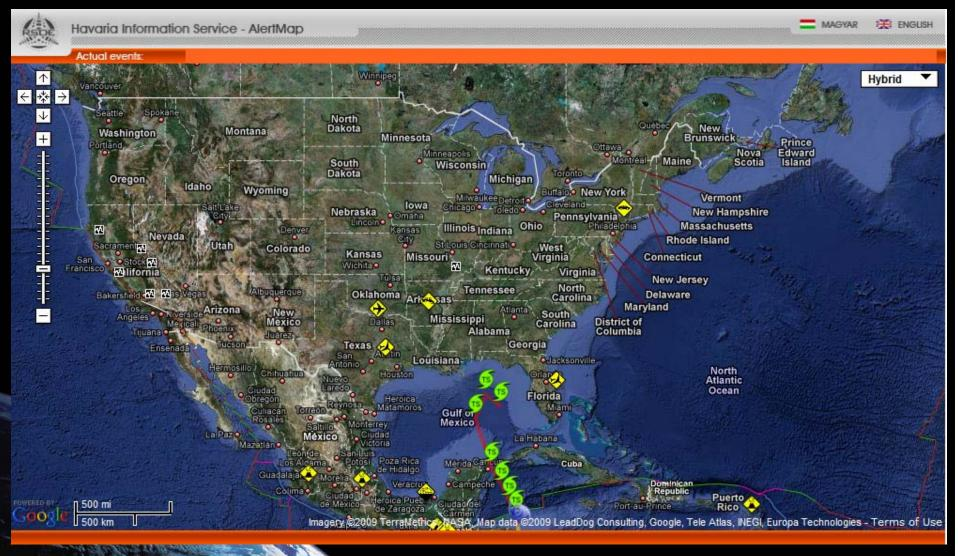
Slow wind source:

equatorial streamer belt


#### Airplane incident during the time when the sun has high activity



#### Airplane incident during the time when the sun has low activity



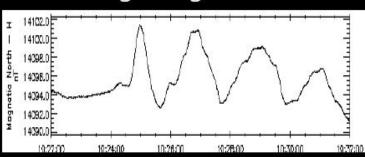
# Aurora



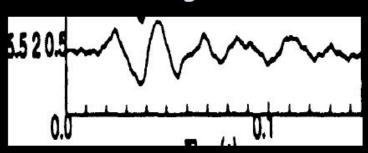
#### Spacequake

#### Earthquake

#### Magnetogram

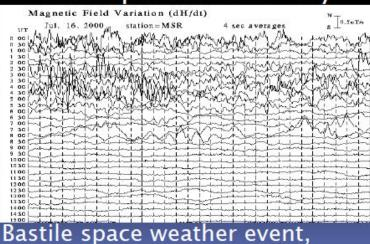


#### Seismogram



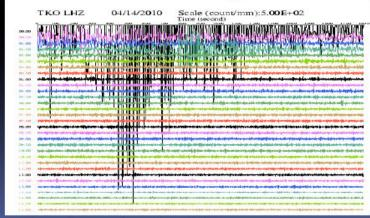
#### **Big Events**

#### "Bad" space weather day



July 14-16, 2000, Kp 9

#### M 6.9 earthquake



Earthquake in China, April 14, 2010, M 6.9

#### Moving to the rhythm of the Sun



space science

Home Space Science About Space Science ESA's 'Cosmic Vision' Science & Technology in-depth Multimedia Science images Science videos Animations Downloads Sounds from space RSS feeds Media centre Press Releases Press kits ESA Television Resources Reference section Glossarv FAOs Science missions... Services Help Legal disclaimer Comments Subscribe Search



#### Moving to the rhythm of the

17 August 2007
Scientists from the Ulysses
mission have proven that sounds
generated deep inside the Sun
cause the Earth to shake and
vibrate in sympathy. They have
found that Earth's magnetic field,
atmosphere and terrestrial
systems, all take part in this
cosmic sing-along.

David Thomson and Louis Lanzerotti, team members of the HISCALE experiment, on board Ulysses, together with colleagues Frank Vernon, Marc Lessard and Lindsay Smith, present evidence that proves that Earth moves to the rhythm of the Sun. They show that distinct, isolated tones, predicted to be generated by pressure and gravity waves in the Sun, are present in a wide variety of terrestrial systems.

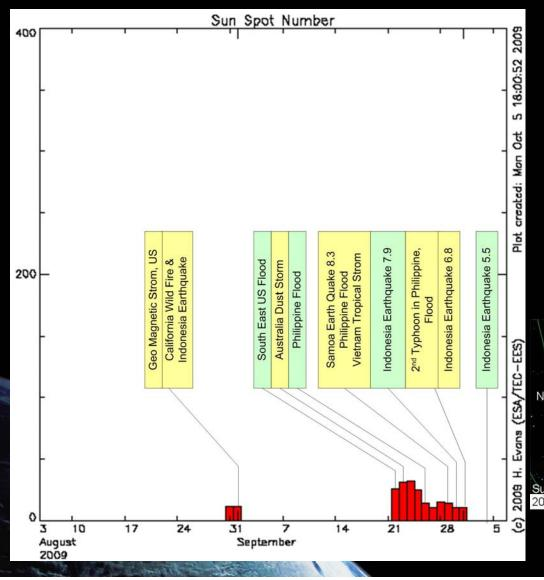
Using highly sophisticated statistical techniques, Thomson and colleagues have discovered these same, distinct tones emitted by the Sun, in seismic data here on Earth. They have also found that Earth's magnetic field and atmosphere, and even voltages induced on ocean cables, are all taking part in this cosmic sing-along.

Although these tones are all around us, it would not be possible for us to hear them, even if we listened very closely. Their pitch is too low for the human ear, typically 100-5000 microHertz (1 microHertz corresponds to 1 vibration every 278 hours). This is more than 12 octaves below the lowest note audible to humans. For comparison, the note to which orchestras tune their instruments (A above Middle C on a piano) corresponds to 440 Hertz.

Scientists from the Ulysses mission have proven that sounds generated deep inside the Sun cause the Earth to shake and vibrate in sympathy. They have found that Earth's magnetic field, atmosphere and terrestrial systems, all take part in this cosmic sing-along.

http://www.esa.int/esaSC/SE MJJYUL05F\_index\_0.html

# The Connection Between Planetary Alignment & Earth's Natural Disaster

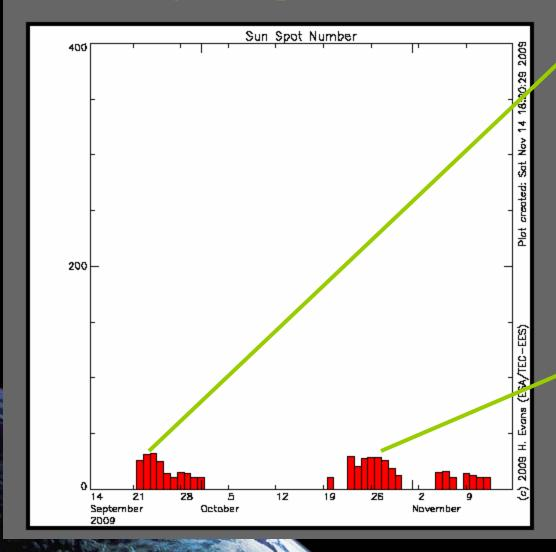


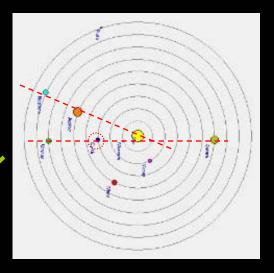
The solar activity around October 26, 2009 did not effect the earth as much as in September since the earth is not in alignment with the sun



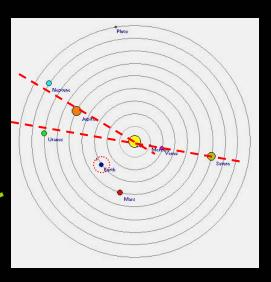
#### Sun Spot and Planetary Alignment

#### **Daily Sun Spot Number**





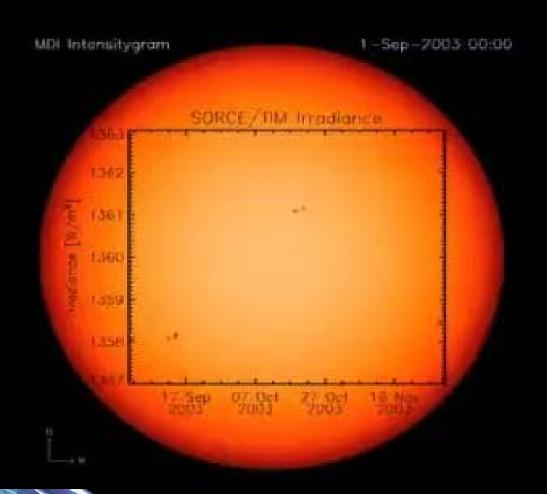
September 21, 2009



October 26, 2009

Mercury, Jupiter, Saturn, Uranus, and Neptune. Jupiter's moon Ganymede has a small magnetosphere 116

# Sunspot and Correlation with Earthquake




#### Case Study: August 31st 2010




August 29






August 30



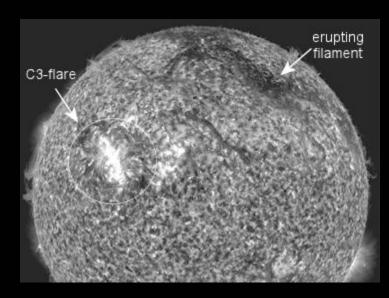
August 31

- Rapid increase in Sunspot
- C-class flare at 7:24 UTC August 1<sup>st</sup>, 2010
- CME 0:12 UTC August 2<sup>nd</sup>, 2010
- New Zealand Earthquake 7 MW, August 3<sup>rd</sup>, 2010 16:35 UTC

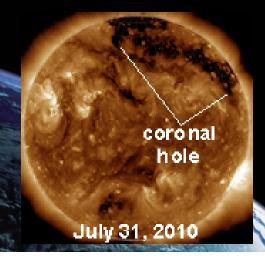


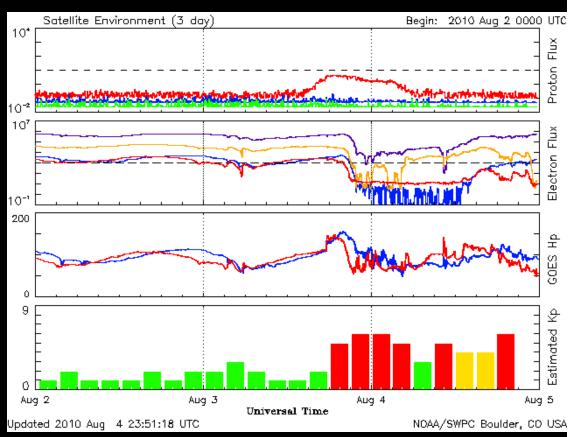
STEREO A
M-Class flare on the
back side of the Sun
August 31 20:55
UTC

#### Solar Events



C3-Flare & filament eruption at 8:55 UTC, August 1st, 2010





Geomagnetic Strom, August 3rd, 2010

# Disaster on Earth during the active Sun



Mount Sinabung Eruption, Indonesia, August 29-30, 2010 September 3<sup>rd</sup>, 2010

http://www.csmonitor.com/World/Asia-Pacific/2010/0903/Indonesia-volcano-eruptionsends-villagers-fleeing-for-the-second-time-thisweek

http://www.alertnet.org/thenews/pictures//CD10.htm



New Zealand Earthquake 7.0 Mw

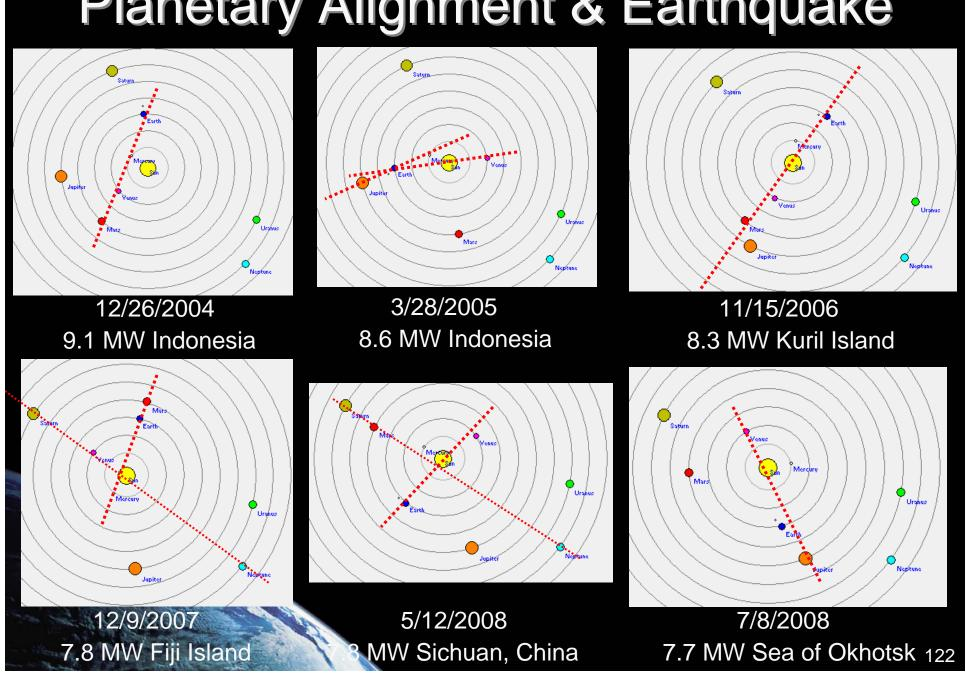


Landslide in Guatemala

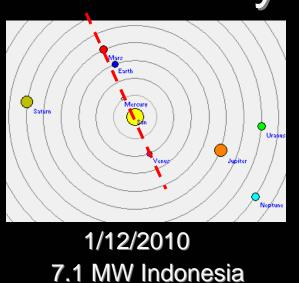
September 5, 2010

# Planetary and Galactic Alignment Past, Present and Future

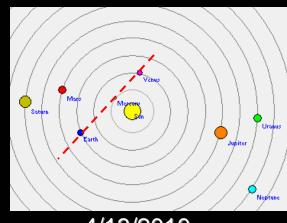
## Planetary Alignment & Earthquake



## Planetary Alignment & Earthquake

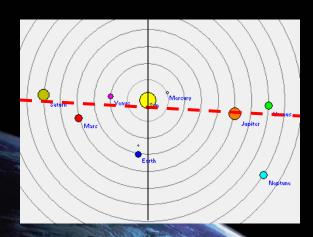


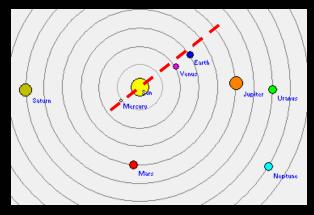
Saturn Vends Marcury Jupiton Regiune

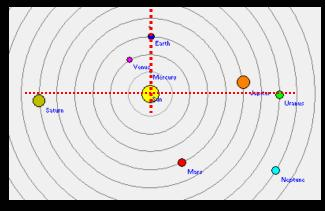


2/27/2010 8.8 MW Indonesia

4/13/2010 6.9 MW China





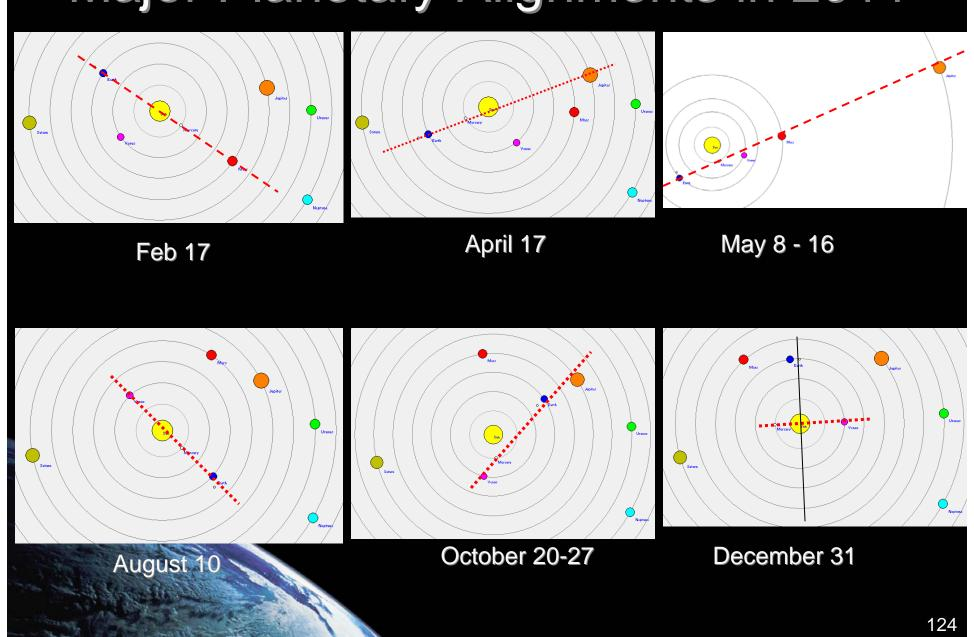


6/12/2010 7.5 MW Indian Ocean

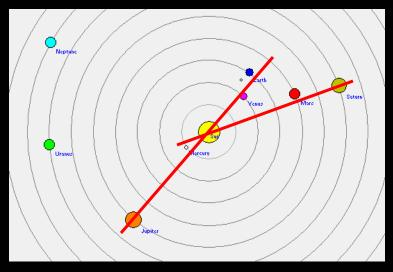
10/25/2010 7.7 MW Indonesia

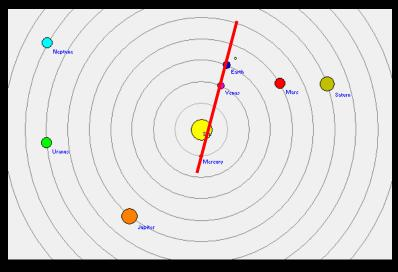
12/20/2010

## Major Planetary Alignments in 2011

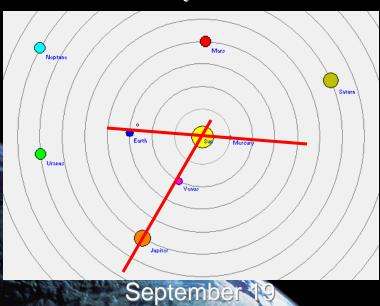


## Major Planetary Alignments in 2012

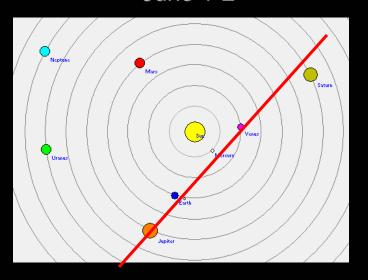




May 5-17

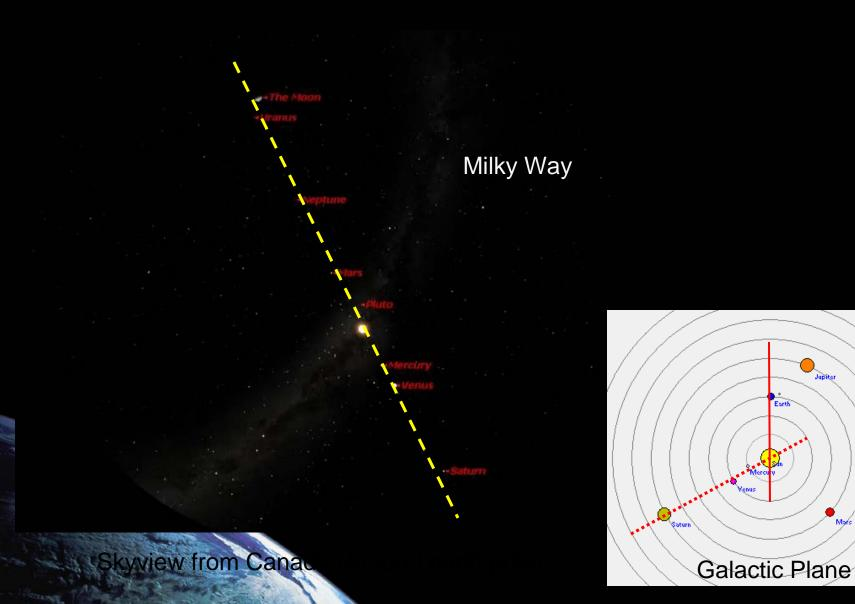


June 1-2

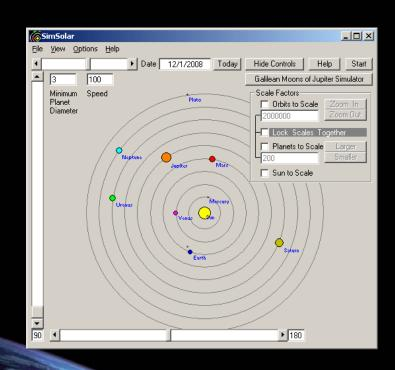


December 5-7

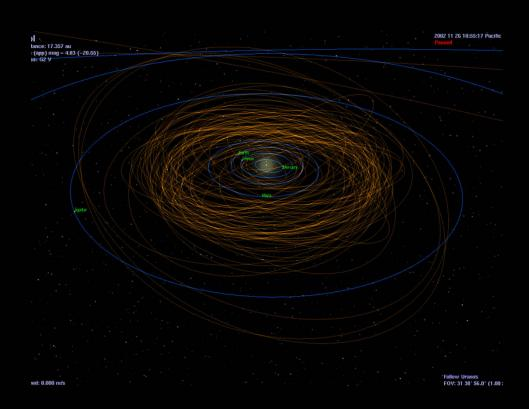
## December 21, 2012 Alignment



# Astronomy Software to Determine Planetary Alignments

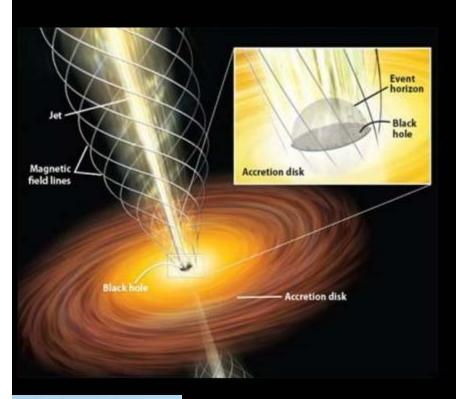



Simsolar : <a href="http://www.pwr-tools.com/simsolar/">http://www.pwr-tools.com/simsolar/</a>



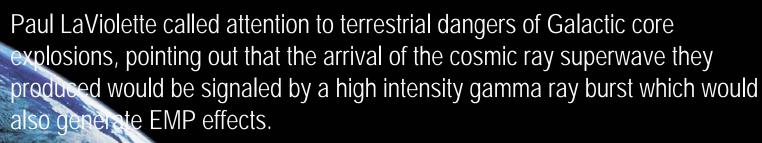
Celestia: http://www.shatters.net/celestia/

## Galactic Super Wave

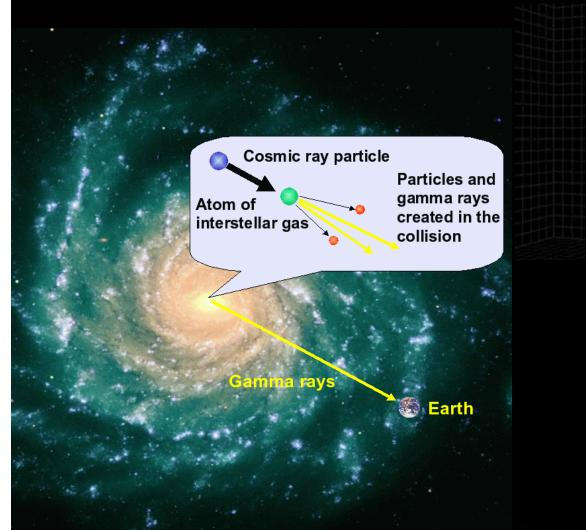








## Gamma Ray Generation




Backgro Colored stots represent gamma rays of different energies. Visible light has energy between about 2 and 3 electron volts (eV). The blue does represent lower-energy gamma rays (less than 100 million eV); green, moderate energies (100 million eV) billion eV); and red, the highest energies (more than 1 billion eV).

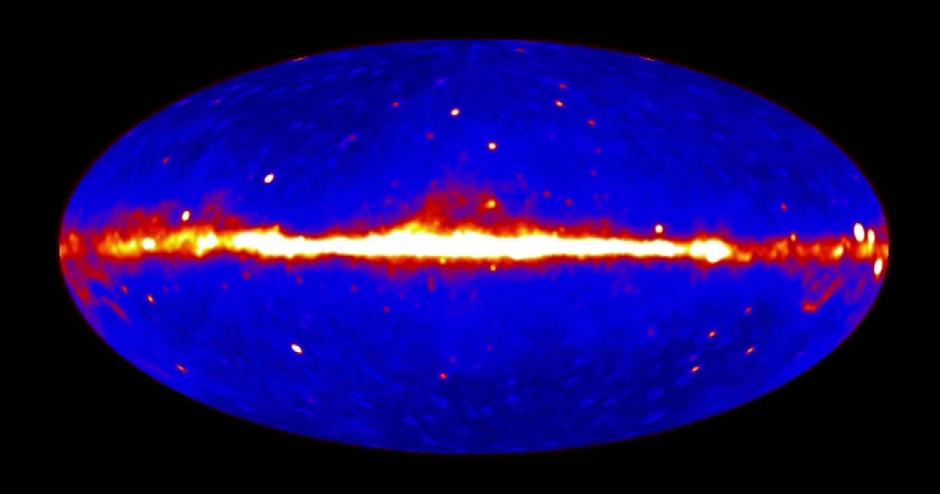
# Blazar 3C 454.3's Record Flare Vela pulsar 3C 454.3 December 2, 2009 Vela pulsar 3C 454.3 November 3, 2009

# Gamma Ray Burst from Constellation Pegasus 7.2 billion light years away

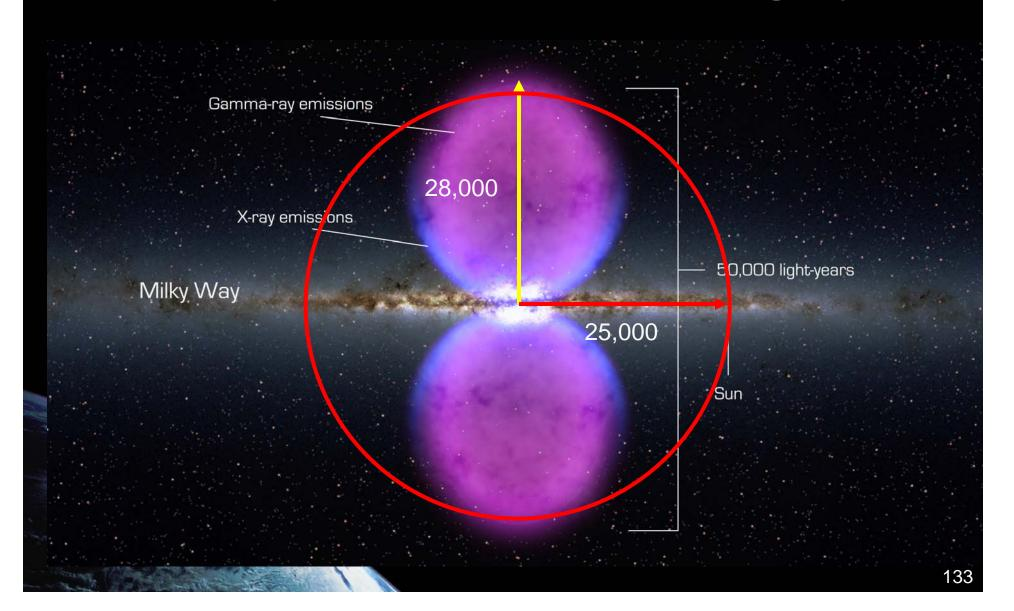
Blazars, like many active galaxies, emit oppositely directed jets of particles traveling near the speed of light when matter falls toward their central supermassive black holes. What makes a blazar so bright in gamma rays is its orientation in space. One of the jets happens to be aimed straight at us, so it is easy to spot when viewed from Earth.



# Detection of Giant Bubble in the Milky Way by Fermi Gamma-ray Space Telescope



# Evidences of superwave in past Gamma-ray bubbles extend 50,000 light-years

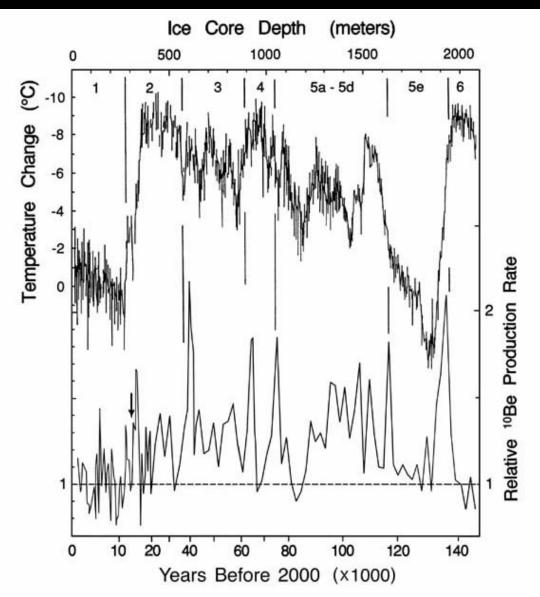






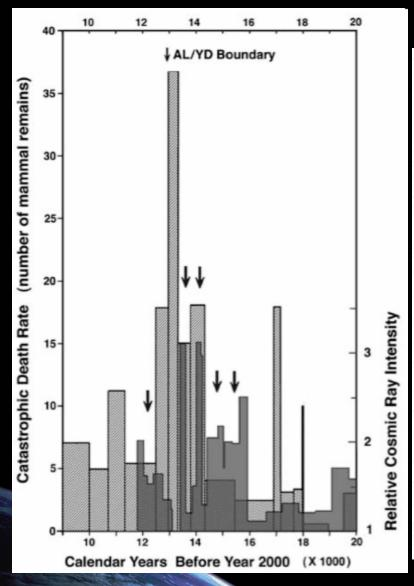
Scientists look for Beryllium10 which is an radioactive isotope of Beryllium. Beryllium10 is created in the atmosphere when the atmosphere is bombarded with cosmic rays

## Ice Core Sample



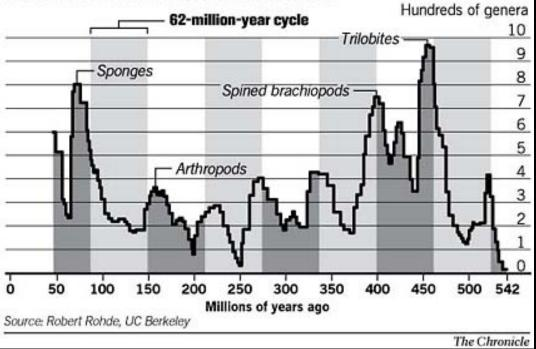


when cosmic rays hit the atmosphere, they produce an isotope of beryllium, <sup>10</sup>Be, which is preserved in polar ice. By examining ice cores, it is possible to estimate cosmic ray fluxes more than a thousand years into the past. Even with the recent surge, cosmic rays today are much weaker than they have been at times in the past millennium.



#### Cycles of extinction and biodiversity

Berkeley scientists have discovered that marine life has flourished and become extinct in unexplained cycles every 62 million years. In the most recent example in the chart below, many types, or genera, of sponges grew most abundant and then vanished about 65 million years ago — the same period when a monster asteroid or comet crashed to Earth and drove the world's dinosaurs to extinction.



High intensity of cosmic ray occurred during the time of the previous ice age and the cycle of extinction

#### Frozen Mammoth






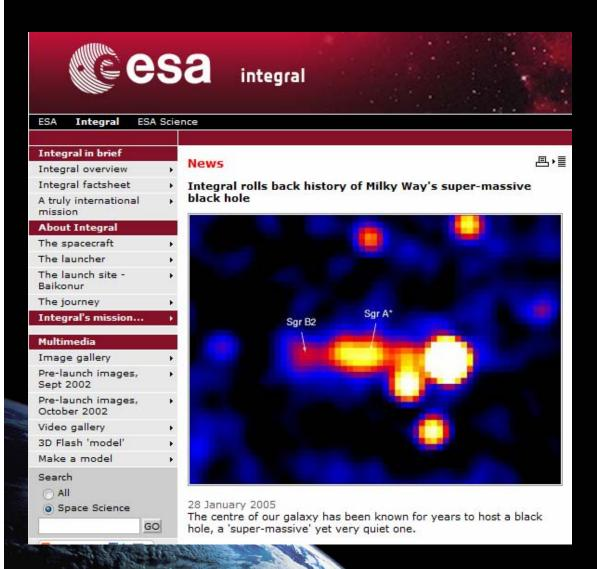
 Many theories have been postulated. One of the most popular is that the hairy elephants were peacefully grazing on grass and buttercups and were suddenly struck by a huge freezing storm blowing from the Arctic Ocean. Millions of them froze instantly.

# The Current Superwave Event

# Optical Image of the Milky Way with Chandra X-ray Pullout



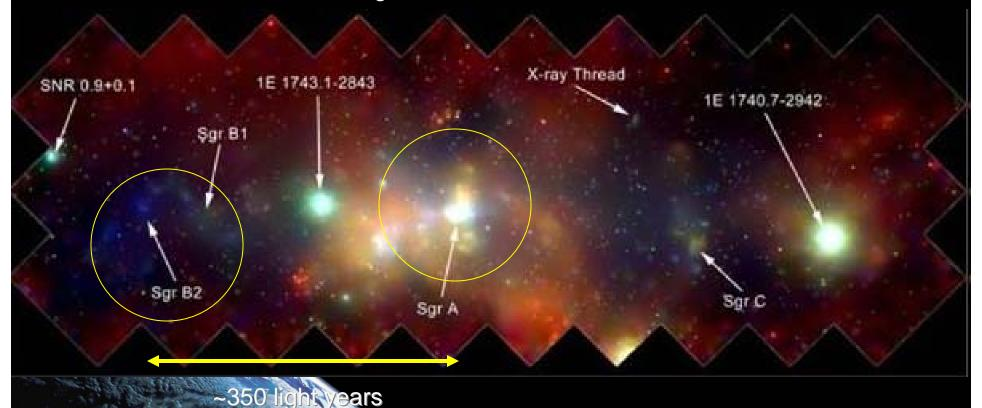
### Galactic Explosion ~ 26,000 years ago



- the Milky Way, hosts a super-massive black hole at its centre. Astronomers call it Sgr A\*
- This gamma-ray radiation is a direct consequence of Sgr A\*'s past activity, in which gas and matter trapped by the hole's gravity are crushed and heated until they radiate X-rays and gamma rays, just before disappearing below the 'event horizon' the point of no return from which even light cannot escape.

"We are now seeing an echo from a sort of natural mirror near the galactic centre - the giant cloud Sgr B2 simply reflects gamma rays emitted by Sgr A\* in the past," says Revnivtsev. The flash was so powerful that the cloud became fluorescent in the X-rays and was even seen with X-ray telescopes before Integral.

Because of its distance from the black hole, Sgr B2 is only now being exposed to the gamma rays emitted by Sgr A\* 350 years ago, during one of its 'high' states. This powerful radiation is absorbed and then re-emitted by the gas in Sgr B2, but this process leaves behind an unmistakable signature.

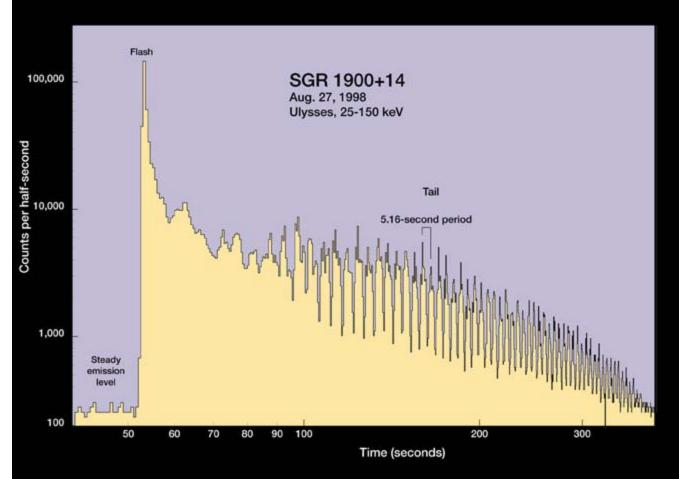


141

## Gamma Ray Burst: Animation



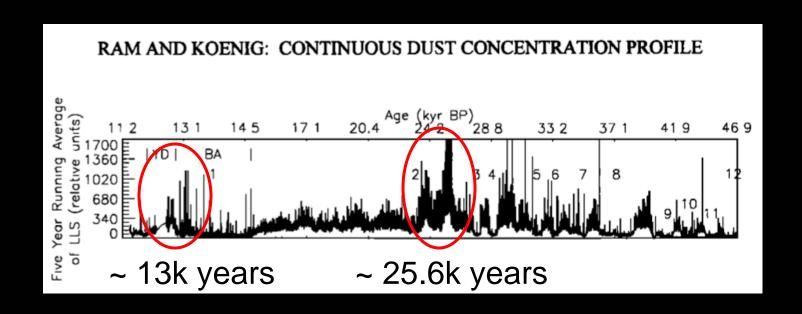
## **August 27, 1998 Event**



On August 27, 1998 a giant flare from SGR 1900+14 set new records for the most intense flux of gamma-rays ever detected from a source outside our solar system. It blitzed gamma-ray and X-ray detectors on seven different spacecraft at locations throughout the solar system.

The 1998 event was close enough and strong enough to ionize Earth's upper atmosphere, damage a couple of spacecraft and disrupt global communication. Since then astronomers place gamma ray bursts from the Glaxy's core at the top of the list of things we *don't* want to happen.

# The terrestrial cosmic ray flux: its importance for climate



Cosmic Ray Flux affects the electrical conductivity of the atmosphere through ion production and is the meteorological variable subject to the largest solar cycle modulation that penetrates into the denser layers of the atmosphere.

M. Ram, M.R. Stolz, and B. A. Tinsley, vol. 90, no. 44, Nov 2009.

Changes in nucleation processes in clouds associated with the CRF can provide necessary amplification [Dickinson, 1978. Burns et al. 2008; Tinsley 2008]

### Summary

- Galactic Superwave occurred in the past around ~ 5,300, 13,000, 26,000 and 40,000 years ago — more often than the conventional science belief.
- It cause major catastrophes on Earth: increase in volcanic activities, flood, high level of cosmic rays.
- The current explosion detected in 2002 and it is coming this way.
- The current Earth's climate change could be caused by the front edge of this wave.